NI 43-101 Technical Report Kimoukro Gold Project Toumodi Department, Côte d'Ivoire

Effective Date: 27 July, 2023 Report Date: 16 July, 2023

Report Prepared for

EU Gold Mining Inc.

Suite 750 – 580 Hornby St. V6VC386 Vancouver, BC, Canada



Report prepared and signed by Qualified Persons:

Riccardo Aquè-EurGeol-Geologist

Diego Furesi – EurGeol – Geologist

CERTIFICATE OF QUALIFIED PERSON

To Accompany the report entitled:

NI43-101 Technical Report - Kimoukro Project,

Toumodi Department, Côte d'Ivoire, 16 of July, 2023.

I, Dr. Geol. Riccardo Aquè, PhD, EuroGeol, as author of this report entitled "EU Gold Mining Inc. Technical Report Kimoukro Gold Project, Toumodi Department, Côte d'Ivoire" (the Report), prepared for EU Gold Mining Inc., dated 16 of July 2023, do hereby state:

- a) I am a consulting Geologist, with office in Piazza Guido Rossa, 6 53040 Rapolano Terme, Italy.
- b) I am and I have been a Professional Geologist registered at the Ordine dei Geologi della Toscana n. 1749 since 2014, and I am a registered member of the European Federation of Geologists (EFG) n. 1865.
- c) I graduated with a Bachelor in Earth Sciences from the University of Siena (Italy) in 1999 and I hold a Ph.D. in Earth Science from the same University in 2009.
- d) Since my graduation I have been continuously working primarily as a field structural geologist, and economic geologist; since 2008, I have been working as consultant geologist for the mining industry, in 10 countries in 4 continents. I have extensive experience with exploration and evaluation of ore deposits of various types, including but not limited to, structurally-controlled, greenstone and sediment-hosted, quartz vein related gold mineralization; I have been the executive geology manager at the gold mine of Laiva (Finland) in 2021.
- e) I have read the definition of "Qualified Person" set out in the National Instrument 43-101 (NI-43-101) of the Canadian Securities Administration and I do certify that by reason of my education, affiliation with a professional association (as defined in NI 43-101) and past relevant work experience, I fulfil the requirements to be a "Qualified Person" for the purposes of NI 43-101.
- f) I personally visited the Kimoukro Gold Project from February 28th to March 8th 2023.
- g) I am responsible for all the items of the present Report.
- h) I am independent of EU Gold Mining pursuant to Section 1.5 of the NI 43-101.
- i) I have read National Instrument 43-101 and confirm that this technical report has been prepared in compliance therewith;
- j) To the best of my knowledge, information and belief, as the effective date the Technical Report contains all scientific and technical information that is required to be disclosed to make the Technical Report not misleading.

Dated this 15 of July 2023 at Rapolano Terme, Italy

Riccardo Aquè, EurGeol n. 1865





CERTIFICATE OF QUALIFIED PERSON

To Accompany the report entitled:

NI43-101 Technical Report - Kimoukro Project,

Toumodi Department, Côte d'Ivoire, 16 of July, 2023.

Diego Furesi Via Diaz, 60, 50055, Lastra a Signa (Firenze) – ITALY Phone: +39 339 60 94 869 <u>diego@eugoldmining.com</u>

I, Diego Furesi, as an author of this report entitled "EU Gold Mining Inc. Technical Report Kimoukro Gold Project, Toumodi Department, Côte d'Ivoire" (the Report), prepared for EU Gold Mining Inc., dated 16 July, 2023, do hereby state:

- a) I am a consulting Geologist based in Italy, Via Diaz, 60, 50055, Lastra a Signa (Firenze).
- b) I am a practicing Geologist and registered member of the European Federation of Geologists (EFG) n. 1189
- c) I graduated with a Bachelor in Earth Sciences from the University of Florence (Italy) in 2002 and I hold a Ph.D. in Earth Science from the same University in 2006.
- d) I have been continuously and actively engaged in the assessment, development and operation of stone and mineral processing projects since 2007.
- e) I have read the definition of "Qualified Person" set out in the National Instrument 43-101 (NI-43-101) of the Canadian Securities Administration and certify that by reason of my education, affiliation with a professional association (as defined in NI 43-101) and past relevant work experience, I fulfil the requirements to be a "Qualified Person" for the purposes of NI 43-101.
- f) I personally visited the Kimoukro Gold Project several times from 2019 to date, including from February 28th to March 8th, 2023.
- g) I am responsible for all the items of the present Report.
- h) I am independent of EU Gold Mining pursuant to Section 1.5 of the NI 43-101.
- i) I have read National Instrument 43-101 and confirm that this technical report has been prepared in compliance therewith.
- j) To the best of my knowledge, information and belief, as the effective date the Technical Report contains all scientific and technical information that is required to be disclosed to make the Technical Report not misleading.

Dated this 15 of July 2023 at Firenze, Italy



Index

1.	Su	mmary	.7
2.	Intr	roduction	11
2	.1	QP Responsibilities and Site Visit	11
2	.2	Currency and Units of measure	12
2	.3	Glossary of terms	12
2	.4	Data Sources	14
3.	Re	liance on Other Experts	14
4.	Pro	operty Description and Location	15
4	.1	Location	15
4	.2	Property description	17
5.	Ac	cessibility, Climate, Local Resources, Infrastructure and Physiography	24
6.	His	story	28
6	.3	Recent Artisanal Mining activity in Kimoukro permit	40
6	.4	Recent history of the permit	42
7.	Ge	ological Setting and Mineralization	43
7	.1	Regional geology	43
7	.2	Local geology	45
7	.3	Project geology	49
8.	Dej	posit Type	51
9.	Exp	ploration	52
9	.1	Remote sensing imagery	52
9	.1.1	Morphometry from DTM	53
9	.1.2	Landsat 8 and Sentinel 2	55
9	.2	Soil sampling	56
9	.3	Rock samples analyses	59
9	.3.1	Petrography and SEM study	60
9	.3.2	Multielement analyses and Fire assays	66
9	.3.3	Hand held XRF readings	66

9.4	G	Geophysics	.67		
9.4	.1	May 2019 IP/Resistivity survey	.69		
9.4	.2	December 2021 IP / Resistivity survey	.71		
10.	Dri	lling	.74		
11.	Sar	mple Preparation, Analyses and Security	.74		
11.	1	Soil samples	.74		
11.	2	Rock samples	.74		
11.	3	QA/QC	.74		
11.	4	Sample security	.74		
11.	5	QP comment	.75		
12.	Dat	ta Verification	.75		
12.	1	Audit of the database	.75		
12.	2	Sample Assay Verification	.76		
12.	3	Audit of exploration work conducted	.76		
12.	4	Adequacy of data	.76		
13.	Min	neral Processing and Metallurgical Testing	.76		
14.	Min	neral Resource Estimates	.76		
15.	Min	neral Reserve Estimates	.76		
16.	Min	ning Methods	.77		
17.	Red	covery Methods	.77		
18.	Pro	oject Infrastructure	.77		
19.	Ma	rket Studies and Contracts	.77		
20.	En	vironmental Studies, Permitting and Social or Community Impact	.77		
21.					
22.	2. Economic Analysis				
23.	3. Adjacent Properties				
24. Other Relevant Data and Information					
25.	Inte	erpretation and Conclusions	.78		
25.	.1	Risks and Uncertainties	.79		
26.	Red	commendations	.79		
26.	.1	Proposed exploration program	.81		
27.	Ref	ferences			
28.	Ap	pendix 1 – soil sample results	.90		

This page is intentionally left blank

1. Summary

This report was prepared as a Canadian National Instrument 43-101 (NI 43-101) Technical Report (Technical Report) for EU Gold Mining inc. (EU Gold, or Company) by the Qualified Person, Riccardo Aquè (RA) and Diego Furesi (DF), on the Kimoukro gold exploration project (the Project) in the Toumodi Region, Côte d'Ivoire.

EU Gold is a Canadian registered and domiciled gold exploration and development company based in Vancouver, Canada.

K Mining SARL, an Ivorian gold exploration and development company incorporated in Abidjan, is the owner of four gold exploration permit applications, named Kimoukro, Oumè, Tiebissou 1 and Tiebissou 2, in Côte d'Ivoire. All the projects are in early-stage exploration phase. EU Gold has optioned 100% interest in the acquisition of all K Mining assets.

The Project is centred at coordinates 5.31°W and 6.83°N (WGS84), about 180 km N of the financial capital, Abidjan, and 25 km S from the state capital, Yamoussoukro. The permit lies at the junction among the autonomous districts of Lac, Yamoussoukro and Gôh-Djiboua, in central Ivory Coast.

The Kimoukro Project consists of one research permit application, and it is coded as: 2073 DMICM 18/11/2022. The Kimoukro permit application covers a total area of 14.48 km². K Mining has priority rights on the permit as the company was owning previously existing exploration permits for about 100 ha within the boundary of the permit; the Minister of Mines agreed that previous permits were dropped jointed to a single permit; the single permit also included all adjacent available land to be permitted.

The Kimoukro permit can be accessed from the Abidjan-Yamoussoukro asphalt highway A3, hence via A4 paved road from the junction to the village of Kimoukro (32 km). The permit can be accessed year-round.

The region is subject to a humid tropical climate, with an average rainfall between 700 and 1,500 mm. Daily average temperatures range between 22 and 32°C throughout the year.

The topography of the Kimoukro project is dominated by flat and foothill landscape with elevation between 135 and 165 meters.

The natural vegetation consists of dense humid forest and clearings made for agriculture and small-scale mining.

The closest population centres to the Project are the town of Kimoukro with a population of 3,000 (2015 estimate), and Kokumbo, with a population of 8,100; there is access to a largely unskilled workforce who are familiar with artisanal gold mining and subsistence farming.

Both Yamoussoukro and Abidjan have specialist mining universities and skilled labour is easily sought. The Bandama River is on the west border of the permit and crosses its boundary twice. Mid-tension power infrastructure crosses the permit from west to east. It is envisaged that this power infrastructure could be easily adapted for any future mine development on the property.

Mobile phone network has reasonably good coverage thorough the area generally with 2G internet connection.

The Kimoukro village has facilities for hosting workforce; preliminary agreement with the local government and tribal authorities is made, to build and maintain an exploration camp and warehouse which can be located at the entrance of the village.

Most gold deposits described in West Africa fit the orogenic model, with gold hosted as brittle-ductile quartz veins, stockworks, breccias and disseminated orebodies, usually in second and third order structures forming dilational jogs, regional fold systems and rheology contrasts. Host rocks are highly variable as mineralisation is structurally controlled and include volcanic rocks, sedimentary rocks, and

granites. Mineralisation is known to occur alongside silicification, carbonization and sericitization primarily in the Birimian mafic rocks, and at the contact with younger intrusions, which in several cases are also cut by late-stage mineralised vein sheets; laterite cover and regolite altered horizons host gold-enriched layers.

In the Kimoukro project area the outcrop exposure is poor; by integration of the few natural outcrops, the artisanal mineworks and previous and recent exploration data, the geology can be sketched as a fringe of Paleoproterozoic greenstone formations including meta-volcanics mainly of basaltic composition, meta-siltstones, and meta-arenites. The mafic sequences are folded and thrusted, and cut by younger intermediate to felsic intrusions (tonalite at Kokumbo, just west of the Project, and granodiorite/granitoids); a mylonite shear zone marks the southern contact of a granodioritic intrusion. The main structural fabric (foliations S1, and S2) trends north-east, parallel to the regional Birimian trajectory. The main trend of contacts of the intermediate to acid intrusions through the permit is more ESE-WNW trending. A polyphase (progressive?) deformation can be sketched from superimposed structural features. The more intact fine-grained mafic rocks (meta-volcanics and meta-volcanoclastics) underwent low to mid-grade greenschist metamorphism and are crossed by veins; they show undeformed sulphide trails parallel to the metamorphic grain, and are cut by mineralised quartz veins. In this frame, provided the very limited data available to date, the bulk of primary hypogene mineralisation seems to be related to late D2 deformation stage, and at least in part, postdates the granodiorite emplacement.

Ductile style overprinting is best described in mylonite, where remnants of earlier schistosity and quartz veins are deformed in tight, detached folds. Brittle-ductile deformation style include brecciation, shear and fracturing of early mylonite shear fabric, which is followed by veining.

The mylonite zone, as well as the granodioritic intrusion sampled in mineworks, are crossed by mineralised quartz+albite+carbonate, gold-bearing veins hosting moderate amounts of sulphides. The mylonite contains syn-post kinematic gold-bearing sulphides and disseminated gold, as a result of transposed older veins, and perhaps some primary gold content.

To the extent of current knowledge, evidences from the Kimoukro permit are compatible with the classic structurally controlled, greenstone hosted gold deposits, and possible intrusion-related gold remobilization with and late vein systems emplacement. The structural framework and the geometry of the contacts, can be reasonably explained as a higher-order structural feature in a major transcurrent tectonic context, overprinting the older tectonic grain.

There is documented history for the Kimoukro project as a satellite of the historic Kokumbo gold district, where an operating mine was active from 1902 to 1958. The old mine entrances are located 5 km east of the property boundary. Rumors report that there are more than 40 km of underground works in the Kokumbo hill; unfortunately, no information is available about infrastructures and ultimate amount of gold produced from the mine.

Previous exploration was done mainly by Equi Gold between 1999 and 2008, and by Perspective Discovery between 2013 and 2018; the work historically completed inside the Kimoukro permit boundary included soil sampling and regional aeromagnetic survey.

Since 2019, DBD international, a private Ivorian company, and Mr. Benjamin Dje, a private person company, undertook exploration work on the Kimoukro permit in smaller artisanal and semi-industrial exploration permits; in 2022 the two companies merged in K Mining sarl, a private exploration and development Ivorian company. K Mining obtained the definition of the permit boundary, and presented application the Kimoukro exploration permit.

Through the course of work to date, K Mining has completed systematic soil sampling, rock chip sampling, grab sampling, geological mapping and IP/resistivity survey on part of the Project corresponding to the former smaller permits; UAV-borne magnetics is planned to be completed in late July 2023.

Soil sampling covered two adjacent areas of 140 ha and 50 ha respectively, totalising 748 soil samples. The best assay value was 6752.4 ppb Au and 676 ppb Ag (ICP-MS); additional 10 soil samples contained over 1000 ppb Au (Fire Assay). Twelve rock samples extracted from artisanal shafts have been analysed with both FA and ICP-MS; the maximum gold values reported are 18.9 g/t was reported for a mafic rock (volcanosedimentary schist), 30.8 g/t Au (altered granodiorite at the contact with mafic mylonite; sample 393).

Two IP/resistivity surveys have been completed in former artisanal permits, covering some 230 ha and investigating a maximum depth of 150 m, and 50 m respectively. The surveys allowed to depict the main geological units, and a structural frame compatible with brittle fracturing. The resulting estimated thickness of saprolite is also inferred.

Other permits surrounding the Kimoukro permit boundary include small artisanal exploration permits, owned by local small companies or private persons; no activity is reported. One artisanal exploitation permit, south-west of Kimoukro; there is no information about the amount of work done nor gold produced, however there is active work and a mechanised gold washing facility was in place at the time of the visit in March 2023.

South of the property, the research permit n. 464 "Beriaboukro" was explored by PDI in 2013-2017; a prospect within a broad gold anomaly zone (>50 ppb Au) extends over the SE corner of the Kimoukro project; this area is centered at an artisanal mining area which is the source of the highest reported rock sample reported by Equi Gold (726 g/t Au).

The current exploration permit including the Kokumbo hill is owned by LacGold, with PDI maintaining interest; it surrounds the Kimoukro boundaries. Known exploration covers the East side of the Kimoukro Permit, which were including on several prospects including the historic mine sites and the artisanal mineworks. Mapping, sampling and drilling activity was commenced by Equi Gold and later continued by PDI, from 1999 until 2018. In the author's knowledge, no drilling was done within the Kimoukro permit. The gold anomaly in soil stretches WNW for more than 6 km from the southern Kokumbo hill with values greater than 100 ppb, and includes the central area of Kimoukro permit. Sampling competed by K Mining confirmed and widened the anomaly zone, which remains open to the North and West.

The former exploration in the area was mostly done in the old "Kokumbo" permit, which includes the Kimoukro Project; historic exploration data and recent academic studies demonstrate the lithological and structural control on mineralisation. In particular, the metabasites (meta-basalts and meta-dolerites) host syngenetic disseminated gold-bearing sulphides at Kokumbo, and are cut by epigenetic quartz veins. The regolith and the laterite (including the argillic saprolite) host widespread supergene gold mineralisation.

To the extent of the current knowledge, there is potential for an economic gold discovery on the property. However, it must be highlighted that the Kimoukro permit is an early-stage exploration program, and considerable work is needed to advance towards economic assessments.

Key point to focus during the next phases should include: understanding of hypogene mineralisation type and stages, by studying sufficient amounts of representative samples; continue with micro- to macroscale observation to unravel the structural setting and its evolution, and properly study and describe, and eventually conveniently group, the existing rock units.

It is also recommended that the current soil grid coverage is extended further north, to follow-up the existing anomaly. The integration of the UAV magnetic survey and field evidences should help refining the local geology and shall be used for further exploration planning.

Trenching and systematic sampling will help in better understanding the nature of the mineralisation in regolite and weathered rock, as well as identify main structures and vein systems, especially in the saprock. The SW corner of the property, next to the historic anomaly, should be sampled with auger drill. For all soil sampling exercise, the depth of sampling must be representative of in-situ soil.

Multielement assay will allow for geochemical anomalies distribution, and study of possible pathfinders. The information will be needed also for further environmental assessments and considerations. Although some perspective gold anomaly zones are already identified, the above activities will provide more roust targeting for subsequent planning of an exploration drill-hole campaign.

2. Introduction

This report is prepared for EU Gold Mining Inc. (EU Gold, the Issuer), a Canadian mining exploration company.

In February 2023, Eu Gold signed a property option agreement with K-Mining sarl (K-Mining, the Owner), pursuant of which EU Gold has the exclusive right and option to acquire up to a 100% interest in the Permit, subject to the reservation by the Owner of a Royalty.

K-Mining is an Ivorian company focussed on exploration and development of gold projects. K Mining undertook exploration activity between 2019 and 2022 on an approximately 150 hectares area inside the boundaries of the exploration permit Kimoukro; most existing work was completed in previously owned exploration permits.

This report presents a summary of the exploration work undertaken by K-Mining that is relevant to the current early-stage exploration project disclosure, as defined by NI 43-101.

2.1 QP Responsibilities and Site Visit

A summary of the Qualified Persons responsible for the information contained in this report is provided in Table 2.1.

The Qualified Persons are not employees or directors of EU Gold or its subsidiaries and are each independent of the Issuer for the purposes of National Instrument 43-101 "Standards of Disclosure for Mineral Projects".

The following Qualified Persons conducted site visits of the Property:

- Diego Furesi, MSc, Ph.D., EFG member n. 1189 (QP), visited the Property several times from 2019 to 2022. The last site visit for this report was from February 28th to March 9th 2023.
- Riccardo Aquè, MSc, Ph.D., EFG member n. 1865 (QP), visited the Property from February 28th to March 9th 2023

Item n.	Report section	Qualified Person
1	Summary	Riccardo Aquè;
2	Introduction	Riccardo Aquè; Diego Furesi
3	Reliance on Other Experts	Riccardo Aquè
4	Property Description and Location	Riccardo Aquè, Diego Furesi
5	Accessibility, Climate, Local Resources, Infrastructure and Physiography	Riccardo Aquè; Diego Furesi
6	History	Riccardo Aquè; Diego Furesi
7	Geological Setting and Mineralization	Riccardo Aquè
8	Deposit Types	Riccardo Aquè
9	Exploration	Riccardo Aquè; Diego Furesi
10	Drilling	N/A
11	Sample Preparation, Analyses and Security	Riccardo Aquè; Diego Furesi
12	Data Verification	Riccardo Aquè
13	Mineral Processing and Metallurgical Testing	N/A
14	Mineral Resource Estimates	N/A
15	Mineral Reserve Estimates	N/A
16	Mining Methods	N/A
17	Recovery Methods	N/A
18	Project Infrastructure	N/A
19	Market Studies and Contracts	N/A

Table 2.1 – Summary of Qualified Persons

20	Environmental Studies, Permitting and Social or	N/A
	Community Impact	
21	Capital and Operating Costs	N/A
22	Economic Analysis	N/A
23	Adjacent Properties	Riccardo Aquè
24	Other Relevant Data and Information	Riccardo Aquè; Diego Furesi
25	Interpretation and Conclusions	Riccardo Aquè; Diego Furesi
26	Recommendations	Riccardo Aquè
27	References	Riccardo Aquè, Diego Furesi
28	Appendices	Riccardo Aquè, Diego Furesi

2.2 Currency and Units of measure

All units of measurement in this study are in metric system, unless otherwise stated. Currency units are in Canadian dollars (CAD), unless otherwise stated. The reference system used is the WGS84/UTM zone 30N (EPSG:32630). For the geographic coordinate system, the reference system is WGS84 (EPSG:4326).

2.3 Glossary of terms

abbreviation	meaning		
Currencies			
CAD	Canadian dollars		
CFA	West African Franc (also XOF)		
Geology term	S		
Amphibolite facies	The set of metamorphic mineral assemblages (facies) which is typical of regional metamorphism between 450°C and 700°C.		
Amphibolite	A metamorphic crystalline rock consisting mainly of amphiboles and some plagioclase.		
Archaean	Widely used term for the earliest era of geological time spanning the interval from the formation of Earth to about 2,500 million years ago.		
BSE	Back Scattered Electron: an image formed by backscattered (reflected) electrons which are emitted by elastic scattering of the incident (primary) electrons		
Craton	A large stable mass of rock, usually igneous or metamorphic, which forms a major structural unit of the Earth's crust.		
CRM	Certified Reference Material, often synonym of "standard" material		
DDH	Diamond Drill Hole		
FA	Fire Assay, an assay method for gold		
Granite	A coarse-grained igneous rock consisting largely of quartz and feldspar.		
Granitoid	A granite like intrusive rock.		
Granodiorite	A coarse-grained acid igneous rock.		

greenschist facies	A set of metamorphic mineral assemblages produced by weak metamorphism of a wide range of rock types.	
Greenstone	A general descriptive term commonly in use for a suite of weakly metamorphosed, mainly basic igneous rocks with associated sediments.	
Greywacke	A type of sandstone.	
ICP-MS	Induced Coupled Plasma - Mass Spectrometry. A multielement assay method.	
IP/Resistivity	A geophysical (geoelectrical) survey method.	
Proterozoic	A geological era from 2,400 million years to 570 million years.	
RAB	Rotary Air Blast, a drilling unit.	
SEM	Scanning Electon Microscope.	
Tonalite	A granitoid which is an igneous, plutonic (intrusive) rock, of felsic composition, with phaneritic texture.	
Trondhjemite	Is a special kind of tonalite, with most of the plagioclase in the rock being oligoclase	
TTG	Tonalite–trondhjemite–granodiorite: a type of granite rock association commonly found in Archean and Proterozoic terrains.	
VLF-EM	Very Low Frequency ElectroMagnetic, a remote-sensing survey.	
Measure		
g	grams	
Kg	Kilogram, 1000 grams	
t	metric ton, 1000 Kg	
g/t	gram per ton, equivalent of ppm	
a.s.l.	above sea level	
ha	hectar	
km	kilometer	
km ²	square km	
m	meter	
mm	millimetre	
ppb part per billion		
μm	Micron, 1/1000 mm	
ppm	part per million, equivalent to g/t	
Kv	Kilo Volt	
% %	percent	
Miscellan		
ASX	Australian Securities Exchange	
PCA	Principal Component Analysis	
1 0/1		
UAV	Unmanned Aerial Vehicle, a drone (used for survey at low altitude)	

Metals	
Au	Gold

2.4 Data Sources

The author prepared this report using information from the following sources:

- Assay data obtained from the Owner as a result of soil sampling and assay campaign;
- Visit to project site;
- Site physical inspection, observation and data validation activities, included but not limited to:
 - Review of remote-sensing study, geophysical survey and geochemical anomaly maps.
 - Selected soil sampling and assaying;
 - Recognition of artisanal mineworks, collection of rock samples.
- Public data from previous exploration enterprises signed by Competent Persons.

Sources of data used in this technical report are mentioned in the text.

The author has no reason to doubt the reliability of the information provided by K Mining.

3. Reliance on Other Experts

The QP's opinions contained herein are based on public data from stock market announcements and media, and private information provided by K Mining, in form of data packages and technical reports; the latter refer to specialistic consulting on geophysics, remote-sensing and microscopy/SEM studies (see related sections under chapter 9). As part of the audit conduced, the QP did check the results of the specialistic studies and had clarificatory discussion with the authors of the reports.

The QP Diego Furesi was directing the exploration activity of K Mining and had complete confidence on the work done.

The QP Riccardo Aquè did reasonable effort in reviewing and verifying the work done. A due diligence review of the information for preparation of this report was competed, which included independent reassay of soils and petrographic study of available thin sections.

The authors are satisfied that the information is accurate at the time of writing and the interpretations and opinions expressed are reasonable and are based on a current understanding of mineralisation processes and host geologic setting.

The QP has relied upon K Mining for information regarding the surface land ownership/agreements, as well as the ongoing process for the issuing of the presidential decree granting the exploration permit. Land titles and mineral rights for the project have been independently reviewed by the QP; however, the QP did not seek an independent legal opinion for these items.

4. Property Description and Location

4.1 Location

The Kimoukro permit is located in a rural area near to Kimoukro village (WGS84) 6°32'0"N, 5°18'20"W, in the Toumodi Department, in the central Ivory Coast. The city of Toumodi is in the Bélier Region in Lacs District, 195 km north from Abidjan via the A3 Highway (approx. 2 h 30 min) and 55 km south from Yamoussoukro (approx. 50 min by car). The roads are both in good condition.

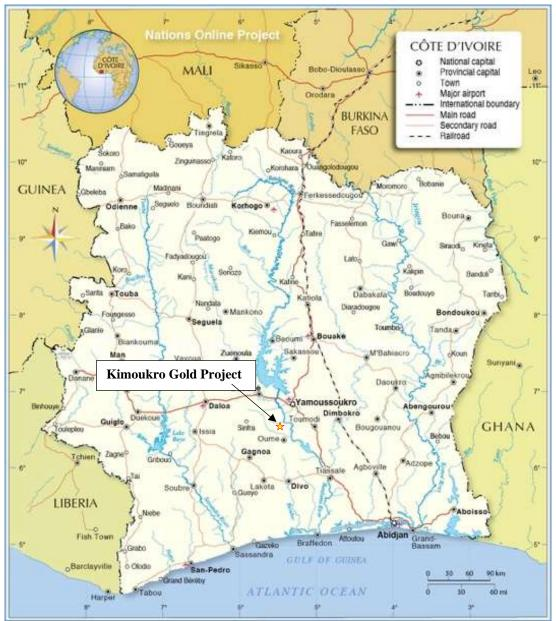


Figure 4–1 - Location of the Kimoukro exploration project.

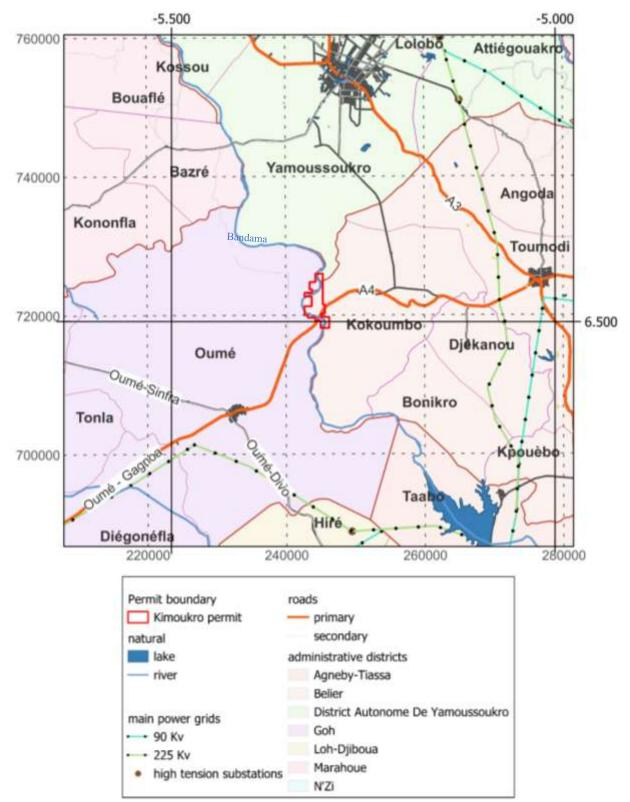
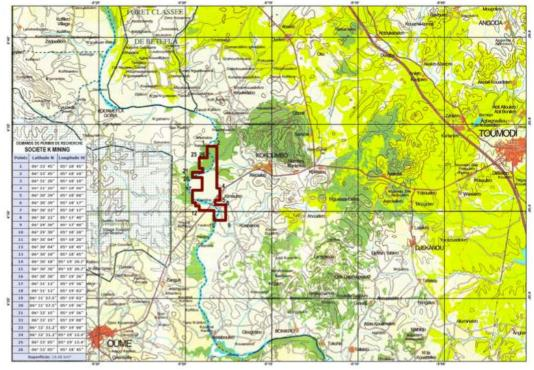


Figure 4–2 - Position of the Kimoukro project in respect to administrative boundaries and main infrastructures. Coordinate systems: WGS84 and UTM 30N

4.2 Property description

The Owner applied for a 14,48 km² industrial exploration permit on September 2022. The Permit is indicated as "Demande de Permis de Rechérche", in the National Cadastre Portal, with the code 2073 DMICM 18/11/2022, corresponding to the date of final acceptance of the exploration permit application.



COORDONNEES GEOGRAPHIQUES DES SOMMETS DU PERMIS

Points	Latitude N	Longitude W	
1	06° 33' 45"	05° 18' 45"	
2	06° 33' 45"	05° 18' 10"	
3	06° 31' 20"	05° 18' 10"	
4	06° 31' 20"	05° 18' 00"	
5	06° 30' 39"	05° 18' 00"	
6	06° 30' 39"	05° 18' 17"	
7	06° 30' 22"	05° 18' 17"	
8	06° 30' 22"	05° 17' 40"	
9	06° 29' 30"	05° 17' 40"	
10	06° 29' 30"	05° 18' 20"	
11	06° 30' 04"	05° 18' 20"	
12	06° 30' 04"	05° 18' 45"	
13	06° 30' 18"	05° 18' 45"	
14	06° 30' 18"	05° 19' 20,7"	
15	06° 30' 30"	05° 19' 20,7"	
16	06° 30' 30"	05° 19' 36"	
17	06° 31' 12"	05° 19' 36"	
18	06° 31' 12"	05° 19' 02"	
19	06° 31' 57"	05° 19' 02"	
20	06° 31' 57"	05° 19' 36"	
21	06° 32' 15"	05° 19' 36"	
22	06° 32' 15"	05° 19' 00"	
23	06° 32' 31,2"	05° 19' 00"	
24	06° 32' 31,2"	05° 19' 12,4"	
25	06° 33' 05"	05° 19' 12,4"	
26	06° 33' 05"	05° 18' 45"	
Superficie : 14,48 ha			

Figure 4–3 - Location of the Kimoukro Gold Project permit and coordinates, extracted from the application for the exploration permit ("demande de permis de recherche") of September 2022

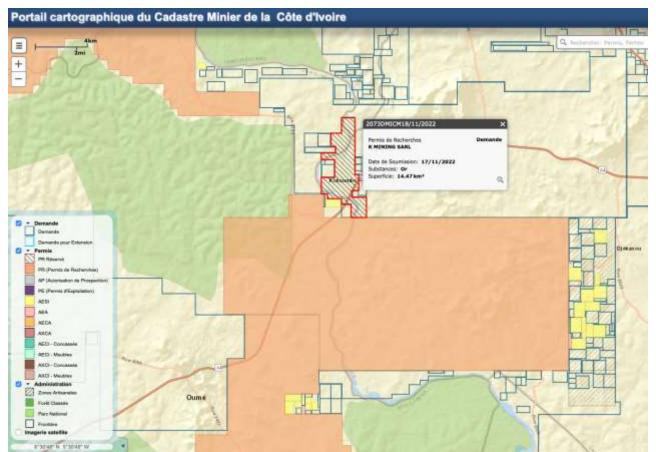


Figure 4–4 - Location of the Kimoukro Gold project "demande de Permis de Recherche", from the Cadastre Portal of the Mining Ministry (last visited: 20/06/2023)

According to the Ivorian mining law (Loi n. 2014-138 of 24 March 2014 *Portant Code Minier*), and the application decree (n. 2014-397 of 25 June 2014), the Exploration Permit is issued by Presidential Decree, on request of the Ministerial Committee.

The exploration permit is valid for a period of four (4) years and can renewable two (2) times for successive periods of three (3) years. An additional renewal may be granted for a period not exceeding two (2) years, under exceptional circumstances.

At the Kimoukro project, the site visit of the Ministerial Committee occurred in December 2022; the assessment included a record of the state-of-art of the property including the updated land use and the impact of artisanal mining. All the requirements included due diligence, payment of due fees, and accounting certification, has been accomplished

The process of releasing the permit is ongoing while preparing the current report. The permit request is in good standing with the Ministry of Mines and Energy and no known impediments exist. The Presidential Decree who will officially grant the permit, is awaited shortly.

In addition to the Kimoukro permit, the owner applied for additional three exploration permits, respectively of 14 Km² (Oumé exploration project, code 0099), 398.5 Km² (Tiebissou exploration project, code 1817), and 399.5 Km² (Tiebissou2 exploration project, code 1820); they are also included in the agreement between Eu Gold and K Mining sarl.

NI 43-101 Technical Report Kimoukro Gold Project

All the exploration permits are located within similar geological setting of Birimian greenstone belts of central Ivory Coast: the Kimoukro and Oumé projects are within the prolific Fereteko-Oumé greenstone belt; the two Tiebssou permits are located in between the Fetekro and the Bouaflé greenstone belts, and include perspective areas with insulated greenstones, and several major shear zones.

The present technical report only refers to the Kimoukro exploration project; the exploration activity on the additional three permits has just started with remote-sensing and regional study.

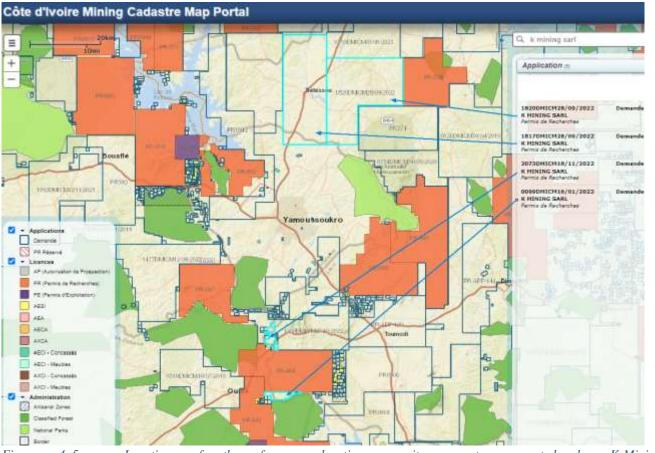


Figure 4–5 - *Location of the four exploration permit requests presented by K-Mining:* <u>https://portals.landfolio.com/CoteDIvoire/FR/</u> last visited: 20/06/2023).

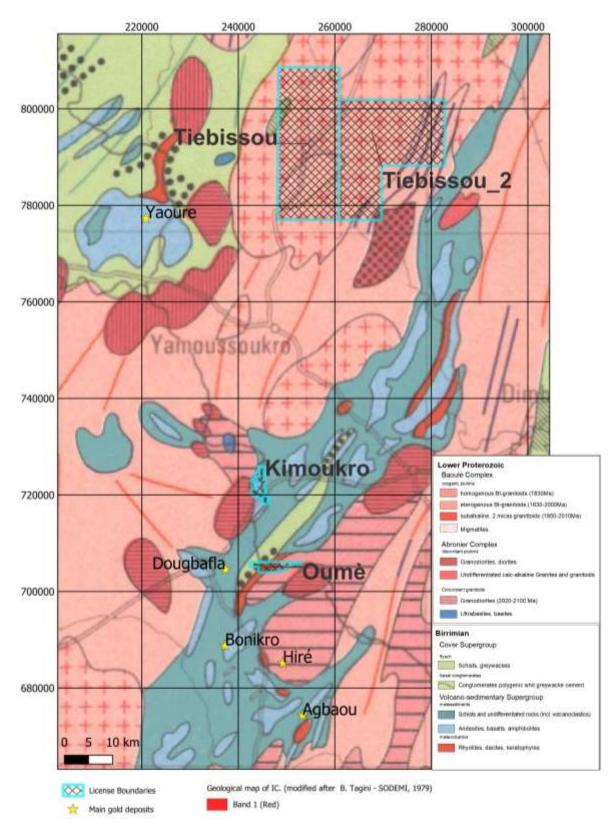
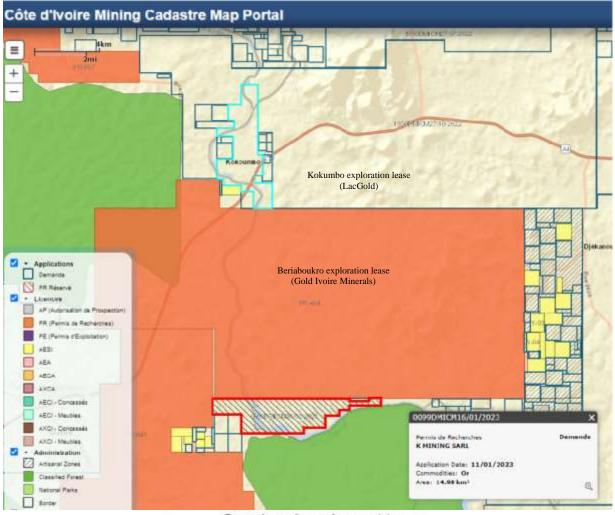


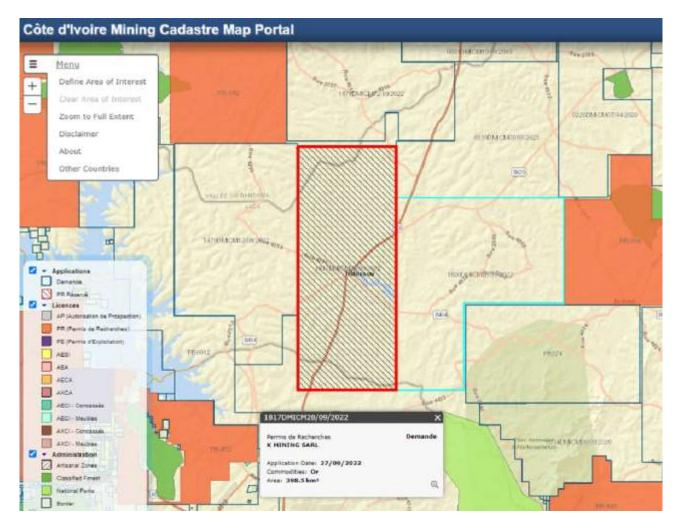
Figure 4–6 – Position of the exploration permit requests by K-mining in the frame of a regional geology map.



Coordonnées géographiques

	SUPERFICIE: 14,90 km	
POINT	LATITUDE	LONGITUDE
1	-06° 22' 58°	05°19/ 42.50°
2	06' 22' 59'	05"15'00.50
3	00' 22' 53'	05"15'00.50
4	06" 22' 53"	05*14' 20.50
5	06' 22' 59'	05*14' 20.50
6	06* 22' 59*	05*13/ 66.00
7	06" 22' 46"	05"13'56.00
8	.06" 22' 46"	05*15 01.00
9	06° 22' 35°	05*15'01.00
10	06" 22' 35"	05+15-22.00
11	06" 22' 24"	05*15'22.00'
12	06" 22' 24"	05*15 50.00
13	06* 21* 59*	05*15 53.00
14	06* 21* 59*	05*16 35.00
15	05" 21" 48"	05*16' 35.00'
16	06" 21' 48"	05*18 43 50
17	00" 22' 26"	05"18 43.50
18	06" 22" 26"	05"19' 42.50"

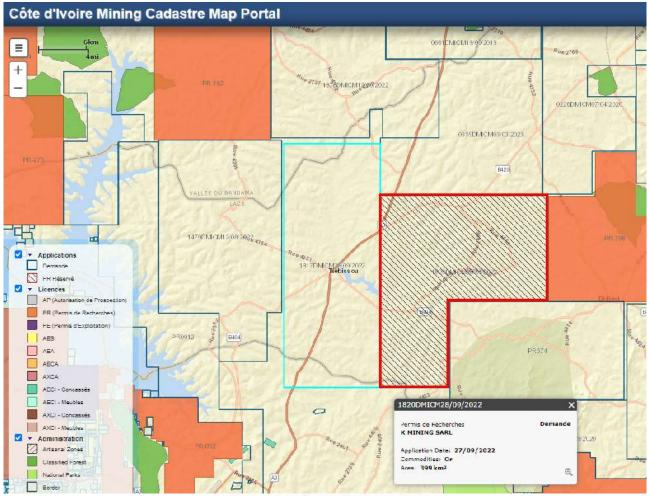
Figure 4–7 - Location - Oumé exploration permit request (from the Cadastre Portal of the Mining Ministry: https://portals.landfolio.com/CoteDIvoire/FR/ last visited: 10/06/2023); corner coordinates from the permit request.



Coordonnées géographiques SUPERFICIE : 398,5 km²

POINT	LATITUDE	LONGITUDE
.1	07*18'35"	05*16'47"
2	07"18'35"	05'09'56'
3	07*01'27*	05*09'56*
4	07*01'27*	05"16'47"

Figure 4–8 – *Location of the Tiebissou exploration permit request (from the Cadastre Portal of the Mining Ministry: https://portals.landfolio.com/CoteDIvoire/FR/ last visited: 10/06/2023); corner coordinates from the permit request.*



Coordonnées géographiques

	SUPERFICIE : 39	99 KIII-
POINT	LATITUDE	LONGITUDE
1	07°14'58"	05°09'56"
2	07°14'58"	04°58'01"
3	07°07'35"	04°58'01"
4	07°07'35"	05°05'07"
5	07°01'27"	05°05'07"
6	07"01'27"	05°09'56"

Figure 4–9 – *Location of the Tiebissou2 exploration permit request (from the Cadastre Portal of the Mining Ministry (https://portals.landfolio.com/CoteDIvoire/FR/ last visited: 10/06/2023) and corner coordinates from the permit request.*

4.3 Legal obligations

The Ministry of Mines sets minimum expenditure requirements to retain the permit, according to the program delineated in the exploration permit request presented by K-Mining sarl; the expenditure requirements for the next 4 years are detailed in Table 4-1.

Year	Minimum expenditure	
	CFA	CAD
1	85 millions	190,318.74
2	100 millions	223,904.41
3	120 millions	268,685.29
4	145 millions	324,661.39

Table 4-1 Minimum expenditure requested by the Ministry of Mines

Conversion used: 1 CFA = 0,0022390441 CAD

5. Accessibility, Climate, Local Resources, Infrastructure and Physiography

5.1 Accessibility

The Kimoukro project is accessed using the national paved road network. The 230 km stretch between Abidjan and Yamoussoukro includes a four-lane motorway. The site is accessed using the A3 highway up to the Toumoudi exit and then the A4 road up the village of Kokumbo. The A4 paved road crosses the east boundary of the Property in correspondence of the Kimoukro village, about 3.5km west of Kokumbo village.

A new road entry can be created by enlarging the already existing footpath which starts from there. Alternatively, 2 km west of Kokumbo, an existing gravel road (in red in fig 5.1) connects directly to the permit.



Figure 5–1 - Location and access to the Kimoukro Project from Yamoussoukro

5.2 Climate

Cote d'Ivoire is located in the transition zone between the humid equatorial climate that characterizes the southern part of the country, and the dry tropical climate of the north, and it corresponds to the As/Aw zone of the Köppen-Geiger climate classification system.

The country generally experiences a rainy season from June to October and daily average annual temperatures range from 22-32°C. The region is subject to a humid tropical climate, with an average rainfall between 700 and 1,500 mm. In the north, the rainy season occurs from June to October, while the dry season is from November to May.

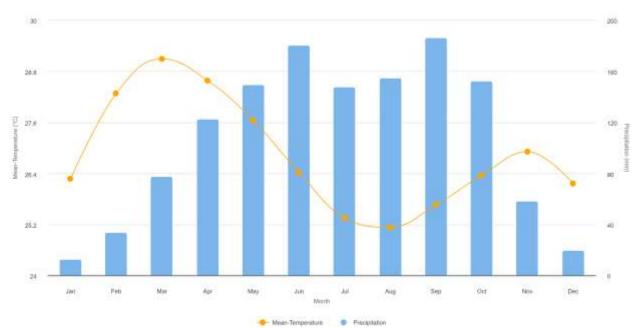


Figure 5–2 Monthly climatology of mean-temperature and precipitation in Cote d'Ivoire 1991-2020 (source: https://climateknowledgeportal.worldbank.org/country/cote-divoire)

5.3 Local resources

The closest population centres to the Project are the town of Kimoukro with a population of 3,000 (2015 estimate), and Kokumbo, with a population of 8,100; there is access to a largely unskilled workforce who are familiar with gold mining and subsistence farming.

The local economy is based on farming cocoa and bananas, and the village, on the route A4, is a small local hub for the local farmers. There is little economy related to other business, i.e. minor fishing, tree and *caucciù* farming activity. A substantial part of the local economy is related to artisanal gold mining, being part of the Kokumbo mining district.

Both Yamoussoukro and Abidjan have specialist mining universities and skilled labour is easily sought. The Kimoukro village has facilities for hosting workforce; preliminary agreement with the local government and tribal authorities is made, to build and maintain an exploration camp and warehouse which can be located at the entrance of the village.

5.4 Infrastructure

The Kimoukro project area is crossed by the A4 paved road, which is accessible to large size trucks. The area is crossed by the mid tension national power grid, which runs parallel to the A4 road and connects to the high-capacity grids at some 20 km distance, West and East. A power substation exists at

the village of Kimoukro, by the house of the head of the village. It is envisaged that this power infrastructure could be easily adapted for any future mine development on the property.

Mobile phone network has reasonably good coverage thorough the area with 2G and spotty 3G internet connection.

The Kimoukro village has facilities for hosting workforce and facilities; preliminary agreement with the local government and tribal authorities is made, to build and maintain an exploration camp and warehouse which can be located at the entrance of the village.

5.5 Physiography

The terrain of the Kimoukro project is mainly a flat area with an elevation ranging approximately from 135 to 165 m a.s.l. (figure 5.2); it is located between the left side of the Bandama River and the Mount Kokoumbo (~520 m a.s.l.).

The drainage system is well developed to the west of the license, where the homogeneous regolith defines a dendritic pattern. To the east of the license, the streams point outwards from the Kokoumbo topography high, and a radial drainage is developed.

The Bandama river is the major river of the region and is the final receptor of the local drainage; his meanders cut the eastern boundary of the property, in N-S direction. The path of the river is controlled by the nature of the bedrock, i.e. lithology contrasts, and structural features.

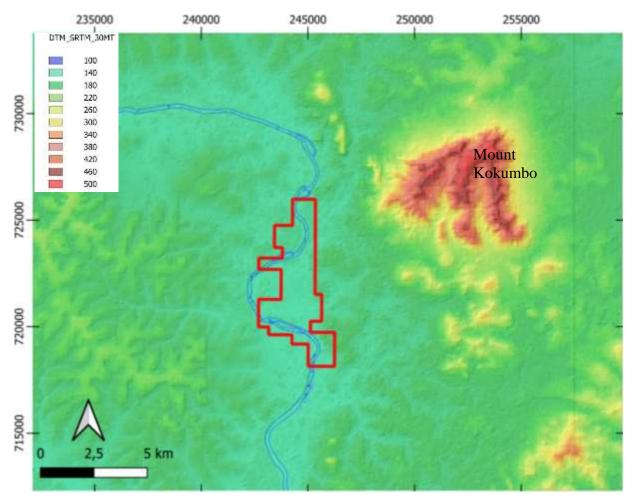


Figure 5–3 – SRTM30 elevation map of the Kimoukro project area and the surroundings

5.6 Land use

From a satellite image interpretation, integrated with field observation, we estimate the following use of the land within the Kukumbro permit.

- Sparse to dense forest dominates the western and norther areas, and the rivers of the Bandama; the forest covers almost 40% of the permit.
- Roughly, 1.5% of the permit is dedicated to cocoa farming, small areas have bananas plants; all plantations and farming activity covers some 4% of the permit.
- Consolidated artisanal mining covers at least 8% (~1.0 km²).
- Low land deforested and not in special use (supposed to be for farming and harvesting, but also colonised by miners) is about 40% of the permit.

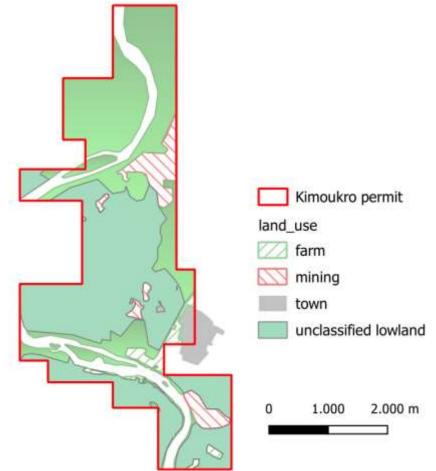


Figure 5-4 - Land use for the permit as sketched from satellite and remote-sensing imaginery

6. History

6.1 Historical notes

The Kokumbo area and surroundings are well known since the early 1800's for the gold content of the soils and rocks, and in the 1850's for the discovery of the Kokum-Boca, one of the main ore bodies forming the Kokumbo gold district. The discovery of gold led to the establishment of an articulated protection and benefits system within the Baulè local community, eventually leading to the foundation of some villages in the region, including the village of Kimoukro, centered in the Property. Kimoukro lies some 1.5 km west of the Kokumbo hill, and about 5 km east of the Kokum-Boca mineworks).

During the third quarter of XIX century, the region of Kukumbo become the principal center of gold mining of the so-called "Baulè region" (after the migration and local settlement of the Baoulè ethnic group from the east; Chauveau, 1978). This richness of gold and other natural resources triggered an obvious interest of the French colonialists, which eventually led to a modern evaluation, assay and mine planning workflows. An industrial operating mine was operating in the period 1902-1958; in this period, the mining district of Kokumbo was the main gold producing center of the region. Since the closure of the mine, only artisanal and basic semi-industrial mining was active.

The following extracts from French newspapers and more recent scientific works refer to the area of Kokumbo Hill, and are source of the information reported in this document.

• From T.H. Kienon-Kabore (2004). La Métallurgie Ancienne De l'or chez les Akan De Côte D'ivoire : Approche Archéologique. Un Apport À L'histoire Des Techniques Métallurgiques. Revue Africaine d'Anthropologie, Nyansa-Pô, (1):

"In 1893, the government of the colony, being informed of the reputation of this area, sent the administrator Pobéguin to recognise the region. Speaking of central Baoulé, Pobéguin claims that the gold mines of Kokumbo are among the most important, that the hills surrounding the village are "entirely riddled with wells" to such an extent that the village chief has forbidden to scatter the wells d'or and proceeded to a proper exploitation of the mountains, starting with the summit. Kokumbo is thus one of the major gold mining centers in the Baoulé region. The hills and mountains were mostly exploited. We have as an example the mountains of Agboua, the hills of Bandama, the mountain ranges of Garégoua-Bocassou. On these massifs, there are the old gold mines of Aouadi, Goumansou-Kokumbo and Poresou. A large number of miners had been exploiting numerous deposits there for centuries".

Further exploration activity in the Kokumbo area dates back to the early 1900s, when the Kokumbo Company Limited was incorporated in London, with the aim of prove the gold resources and eventually sell to investors.

The following citations can be found in the history archive of French colonial companies: <u>https://www.entreprises-coloniales.fr/afrique-occidentale/Kokumbo_Ivory_Coast_Cy.pdf</u> (translated from French by the author).

• From Le Journal des chemins de fer, 21st February 1903:

"Since the earliest times, the natives exploited various gold centers in this region, which also provides many species of wood for construction and furniture. The Kokumbo domain, in its southern part, is very gold-bearing. The gold is contained in quartz veins. [...]

Kokumbo mines. — The indigenous works extend for more than 60 hectares. Many shafts were dug, some up to 40 meters. Several quartz veins cross the region. We only looked at two.

One, the East vein, is very thick and measures up to 2 meters in places. Assays results have yielded only mediocre results. On the contrary, the West vein, less powerful, yields 3 to 180 grams of gold per ton, with an average of 26.9 grams.

Exploited intensively by the natives, with their primitive means, this deposit was abandoned; it is necessary to do some additional research to definitively determine the nature of the ore deposit.

[...] The Kokumbo property is reputed to be the richest in the Ivory Coast."




Figure 6–1 Kokumbo (Ivory Coast) Company Limited share warrant to bearer. 25 shares at 25 francs each. From https://www.entreprises-coloniales.fr/afrique-occidentale/Kokumbo_Ivory_Coast_Cy.pdf

• From Le Monde Dentaire, July 1909 (Financial Bullettin):

"The Kokumbo (Ivory Coast) Company Ltd was incorporated in December 1902. By an agreement between itself, the Compagnie française de Kong and the Assim Fesu and Gold Coast Syndicate Ltd, it holds the ownership of the soil and subsoil over 30,000 hectares located near the town of Kokumbo, east of the Bandama River and its tributary, the N'zy, and another 250,000 hectares further west, approximately between Bandama and the Liberian border.

The Society has sent several missions to its ownerships. Among them it is worth to mention the one directed by Mr. Philippot, in 1905, which raised the plan of 10,000 hectares of land. These 10,000 hectares are spread over a line of about 12 kilometers, perpendicular to the confluence of the N'zy and the Bandama. All along these twelve kilometres, one encounters native works carried out either on the seam itself, with the aid of extremely primitive shafts, or on alluvial deposits.

Returning from his mission, Mr. Phillipot shared his interesting discoveries with some of his friends in Lyon who formed a syndicate in order to verify Mr. Phillipot's statements on the spot. A second mission was sent which focused its efforts on the Kokumbo-Goumansou deposit for quartz and the Aloukro valley for gold-bearing land. It was therefore on these two points that the efforts of the mission were specially directed.

Quartz. — The expert engineer checked the Kokumbo-Goumansou deposit and cut on a surface of 4.5 hectares an almost horizontal layer of quartz with an average thickness of 0.80, holding 25 grams per ton.

It establishes as follows the characteristics of the ore deposit discovered:

- Surface of the layer: 45,000 meters.
- Layer thickness: 0.80m.
- Ore cube cut: 45,000 x 0.80 = 36,000 m. cubes. Quartz density: 2.25.
- Weight of quartz: 36,000 x 2.25 = 81,000 tons.
- Weight of gold: 25 grams per tonne, $81,000 \times 25$ gr. = kg. 2,025.
- Value of gold: 3,300 francs per kilogram.
- Value of the ore: $2,025 \times 3,300 = 6,682,500$ francs."

The following information are found in the database of the French colonial enterprises at <u>https://www.entreprises-coloniales.fr/afrique-occidentale/Min.-indus.-immob.-Cote-Iv.pdf</u>.

The production of the Kokumbo mine district was 21 kg of gold, while in the next 6 months the production dropped to 8 kg due to problems with the mining equipment.

After the initial period, the exploitation of the mine of Kokumbo was exploited by the Minière Industrielle et Immobilière de la Côte-d'Ivoire (MICI), incorporated in Paris in 1926. The MICI program "consists in equipping the exploitation with new equipment already at work and appropriate for the most judicious treatment deposits recognized and already developed. This program also includes the development of prospecting and research work in galleries over an area that can reach 5,000 hectares under the same conditions of soil and subsoil ownership" (Les Annales coloniales, 1er décembre 1926). MCI acquired all the rights for the exploitation over 780 hectars, as well as all the mining facilities and infrastructures, and produced 40 kg of gold during the first ten months of exercise, exceeding the forecasted production of 6-8 kg of gold per month; in 1928 the gold produced per month during the next year. In June 1929 the MICI was "completing the transformation and expansion of its factories to increase its capacity to monthly processing of 5,000 tonnes of gold ore starting next August. It has considerable equipment, including gasifiers and engines of a force of 300 C.V., excavator, crushers, laundry, stampers, tube-mill, etc., etc., with power plant" (Les Annales coloniales: revue mensuelle illustrée, juin 1929).

Despite the good initial results, the costs for production and shipment, along with investments in equipment and infrastructures, caused serious accounting issues: the MICI had to sell the mine in 1930. The MICI was dissolved in 1931.

The Kokumbo (Ivory Coast) Company limited continued the gold production until the dissolution of the company in 1958, marking the official closure of the industrial mine of Kokumbo.

No detail is known about the consistency and extension of the underground mine work at Kokumbo mine; the entrances of two adits are still visible.

After the mine closure, the Kokumbo area remained active as a semi-industrial gold district, although poorly mechanised techniques have been used for the years to come: the extraction remained essentially artisanal.

The mining activity continued in the next period up do date; in present time, the area of Kokumbo is intensively exploited by artisanal and semi-industrial local miners, in trenches, pits, and shafts.

The miners mainly exploit eluvial and colluvial deposits, i.e. laterite and saprolite alteration zone. The local mining community was growing and miners joined in cooperatives, in order to handle fair trade and mitigate fights. The technique of excavation is rudimental and there is no planning; one area is being excavated, soil washed on site, while rocks are generally milled processed at the facilities in Kokumbo. The semi-industrial mining permit allows for the use of an excavator and mechanised equipment, as opposite as artisanal permit.

On the other hand, illegal artisanal mining is widespread despite the property boundaries, as it is the case in the Kimoukro permit, among many others.

Even if local media and reportages suggest that a quantity of several kg of gold is being produced per month at Kokumbo, no direct official or detailed information is available to the author regarding the historical period from the mine closure to the modern time, nor gold production reports/estimate.

As a matter of fact, the artisanal mining has never stopped at Kukumbo, moving from one spot to another, including several areas within the Kimoukro project.

6.2 Previous exploration

In the 1950-1960's, country-wide reconnaissance prospecting was commenced by the Cote D'Ivoire Government Geological Agency SODEMI (Société pour le développement minier de Côte d'Ivoire). Reports available at SODEMI include a list of gold and other commodities occurrences (figure 6-2; reporting data from Degout D., 1951; Sonnendrucker, 1967; Knopf, 1969).

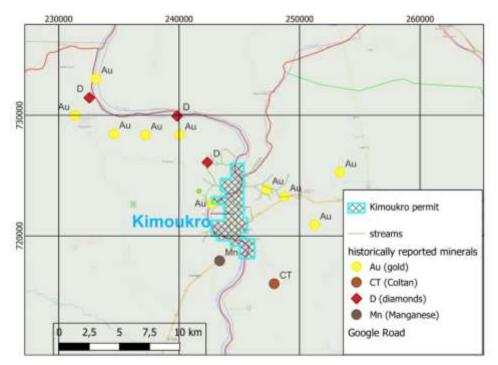


Figure 6–2 - *Various commodities occurrences from SODEMI reports (position from the portal of geo- mining data of Ivory Coast: <u>http://igeomedia.com/~kassi/gabarit web infominci/;</u> accessed 20/06/2023)*

The Kokumbo gold district has been further explored by SODEMI and Skeena Resources Limited, since the 1980's. The work was carried out in joint venture by both companies in the period 1985-1991 and included soil sampling, geological mapping, trenching, pitting, ground magnetic survey, VLF-EM geophysical survey, drilling. The information is retrieved indirectly from public announcements by subsequent owners, i.e. Predictive Discovery limited (PDI), and from press release on local media. The exploration was continued by Equi-Gold C.I S.A. (a subsidiary of Equi-Gold NL, a former ASX listed company, EQ), with the main goal of develop the resources identified by the SODEMI JV. The exploration efforts of Equi Gold noticeably led to the development of several important deposits and future mines, including Agbaou, Bonikro, Dougbafla, Hiré (totalizing some 5.5 Moz of gold), all within

It must be highlighted that the shape of the research permit borders did change over time: the former research permit "Hiré" of Equi Gold, as well as the former "Kokumbo" research permit of Predictive Discovery, were including the Kimoukro permit currently owned by K-Mining; the Oumè permit is enclosed in the old research permit "Beriabouko" granted to Predictive Discovery, as shown in figures 6.2 and 6.3.

the same geological belt, and at a distance from 16 to 35 km SW of the Kokumbo area.

A review of the exploration activity and results from the areas of interest was done; the primary source of information, for the following paragraphs, is the Australian Security Excange (ASX) archive: <u>https://www2.asx.com.au/markets/trade-our-cash-market/historical-announcements</u>. This report only deals with the information close to, or in similar geological context of the Kimoukro permit.

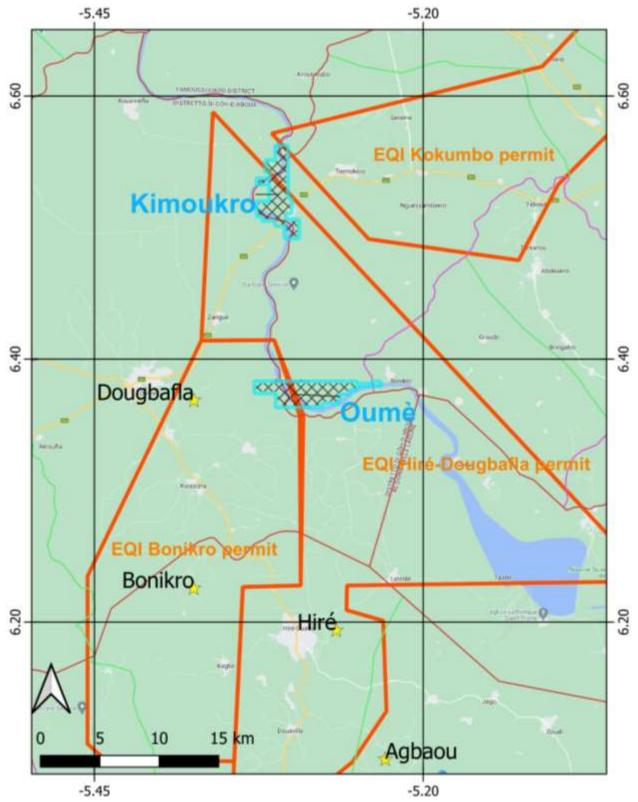


Figure 6–3 - Map showing the extent of the exploration permits owned by Equi-Gold (digitized from the maps accompanying the December 2005 quarterly report: <u>https://announcements.asx.com.au/asxpdf/20060131/pdf/3v7s7j310drxp.pdf</u>), in respect to the Kimoukro and Oumé permits currently owned by K Mining sarl. The stars mark the main known gold deposits (>1Moz) in the district.

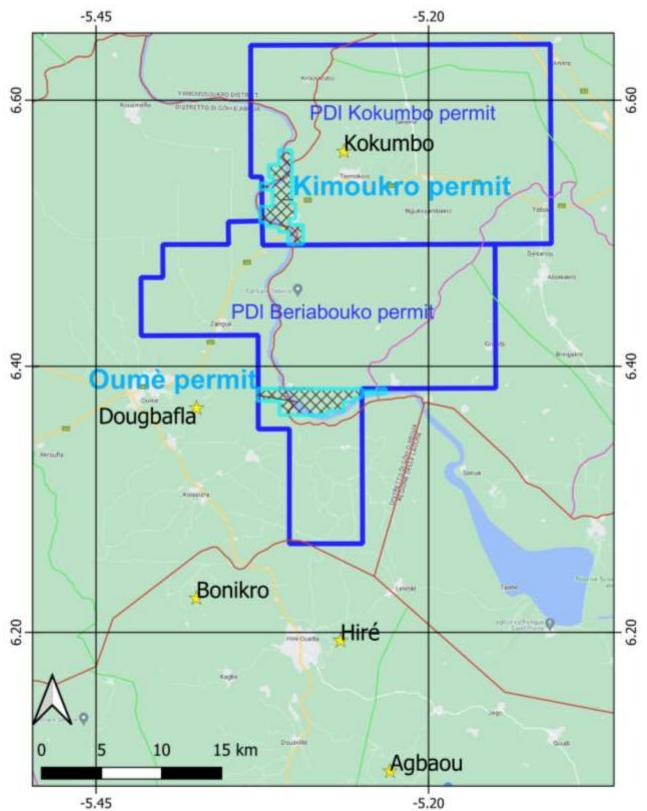


Figure 6–4 - Map showing the extent of the exploration permits owned by PDI - Toro, and LGI (digitized for 31 January 2017 quarterly report: <u>https://www.asx.com.au/asxpdf/20170131/pdf/43fn7d3rs276gq.pdf</u>), in respect to the Kimoukro and Oumé permits currently owned by EU Gold. The stars mark the main known gold deposits in the district.

In the period 1996-2007, Equi Gold completed soil sampling, trenching and initial drilling with a rotary air blast system (RAB). Soil and chip anomaly confirmed several prospects for gold within the Kokumbo and adjacent prospects. Exploration was substantially suspended in occasion of political and social crisis, i.e., in several periods around 1999 and 2002, and from late 2004 through late 2005.

Equi-gold was reporting high-grade results from some drilling at the old Kokumbo mine sites, and in satellite areas; no drilling was done within the Owner's Kimoukro permit boundary, as in the knowledge of the author. Soil and laterite sampling campaigns by Equi Gold included part of the current Kimoukro permit, where a broad soil anomaly >50ppb Au was recognized.

As a significant part of the exploration work, Equi-Gold completed a low-altitude regional aeromagnetic survey (32746 linear kilometres at 200 m spacing, 100m spacing over advanced projects only), covering several prospects including Kokumbo, and fully including the area of the Kimoukro and Oumè property (survey completed announced by Equi Gold ASX announcement of 31 March 2007).

Equi-Gold merged with Lihir Gold limited (LGI) in 2008, shortly after the opening the Bonikro gold mine (1.3 Moz indicated resources were estimated in March 2008). LGI further merged with Newcrest mining in 2010 (Newcrest market relase of 27/08/2010). Newcrest was conducting regional and focussed exploration in Ivory coast through the controlled LG CI; however, there is no significant exploration activity reported for the areas near the Kimoukro property, from 2008 to 2013.

Newcrest progressively sold its assets and left the West Africa mines in 2017, maintaining interest in the exploration, outside the Bonikro-Hiré gold district.

The research permits around Kimoukro changed owners and there is a lack of records until 2013. In June 2013, Predictive Discovery limited (PDI) reached agreement with the owner of the Kokumbo permit application, Ivoir Negoce (ASX announcements of 8/07/2013 and 31/07/2013). PDI reported that Equi Gold prepared a resource estimate for the laterite mineralised soils; details are unknown, however estimate grade was >3g/t Au. Field work commenced at the historical sites and artisanal minework. The so-called Aoudia prospect was inside the Kimoukro current research permit (fig. 6.5).

NI 43-101 Technical Report Kimoukro Gold Project

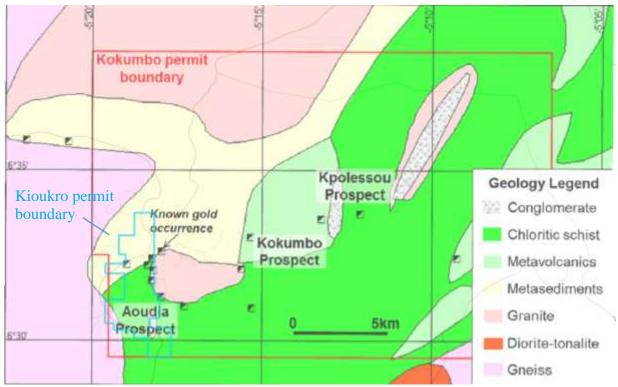


Figure 6–5 - A geology map showing the reported and observed gold artisanal mining sites, in respect to the Kimoukro permit border (source: https://announcements.asx.com.au/asxpdf/20130731/pdf/42hcl29qkbtg8w.pdf).

From 2014 through 2016, PDI in joint venture with Toro Gold limited, continued exploring the Kukumbo prospects and nearby.

In several JORC-compliant regulatory ASX announcements, it is stated that historical data and previous exploration indicate that the Kokumbo permit "*has a gold soil anomaly covering 1 km*² *close to the historic Kokumbo mine, with many values exceeding 1g/t Au, historical drill results of up to 3m at 12g/t Au and historic trench results of up to 64g/t Au*"; the public announcements refer to 286 soil and lag samples, 520 trench samples, and 11 drill-holes, having coordinates and Au content (Predictive Discover limited, ASX announcement, 22 June 2015).

The exploration work carried out by Toro Gold and PDI included the compilation of historical data, geophysical survey and new soil geochemistry and channel sampling for a total of 4800 samples; a diamond drilling (DD) program of 2000 m in 15 holes, was completed in 2016 to test the mineralization focussing on old mine works and recent artisanal pits, at the Kukumbo hill. The sampled area partially covered the central eastern side of the Kimoukro permit.

The results of PDI's exploration campaign included outstanding intercepts, according to the ASX announcements made by Predictive Discovery on 10 november 2015, and subsequently, May 15 and June 14 2016. Among the results of exploration, highlights include:

- Reported gold anomaly on soil and saprolite exceeding 2km²>0.5 g/t Au;
- several mineralised drill-hole intercepts reported, for a total of some 40 m of intercepts in 14 holes, with grade ranging from 0.53 g/t Au to 16.05 g/t Au, with best value of 7.5m at 16.05g/t Au starting from surface; a cut-off grade of 0.5g/t was used for reporting (PDI & Aurora Minerals, ASX announcement of 14 June 2016).

PDI was also owning the exploration permit called Beriaboukro, just south of the K mining's Kimoukro project and former Kokumbo permit; the Beriaboukro permit stretched south down to the Oumè property (refer to fig.6.2).

PDI released the results of the last soil and rock sampling campaign completed in 2016 (i.e. ASX announcements of 21/09/2016 and 2/02/2017): high grade values from veins and broad zones of gold anomaly in soil were reported; the north-western anomaly of Beriabroukro prospect (>100 ppb) is centred at the former artisanal mine site of Ndingionan, a locality some 5 km south of the SE corner of the Kimoukro permit; said soil anomaly stretches up to the k Ming's Kimoukro permit boundary and it is not closed (fig. 6.6).

The aeromagnetic survey previously acquired by Equi Gold and encompassing the Kokumbo and Beriaboukro, (hence including the Kimoukro permits), was reprocessed by PDI in 2010 and 2017; some of the maps are published (i.e. PDI ASX announcement of 31/01/2017; figure 6.7).

In 2018, an additional 2000 m, 15 holes diamond drilling program was completed by Toro Gold and PDI, following a ENE trend identified by high chargeability/low resistivity and anomalies of gold in eluvial soil and saprolite; the PDI's ASX announcement of 24 December 2018 reported 18 intercepts in 11 holes, with gold grade between 0.43 g/t Au and 4.22 g/t Au. This last exploration campaign was testing the historical mine of Kokumbo, and a satellite area to the NE, respectively some 5 km east and 9 km ENE of the centre of the Kimoukro property.

Apparently, no further significative exploration work was done in the Kokumbo and Beriabroukro prospects close to the Kikoumbo permit, after PDI completed the 2018 program.

In 2019, Predictive Discovery announced the decision of suspending the exploration in those areas: "Recent drill results at Kokoumbo have emphasised the complexity of the geology there. While drill assays have demonstrated significant gold on both the Kokoumbo and Beriaboukro permits, further work is needed to achieve the targeted one-million-ounce discovery that the JV partners require.

The JV will consider its options at Kokoumbo over the coming months, allowing work at Boundiali and Ferkessedougou North to be accelerated" (ASX announcement of 16/01/2019: https://announcements.asx.com.au/asxpdf/20190116/pdf/441wz3ny5kkhxz.pdf).

PDI continued regional exploration efforts, however the focus was on the advanced exploration and some future mine projects, including, Hirè, Doughbaflà, Lafiguè, Chapel, Boundiali, Ferkessédougou (totalising some 9Moz).

After further merging and arrangements, PDI and Toro gold dopped few assets, including the research permit Kokumbo, which was subsequently fractionated.

The gold district of Kokumbo, where the project lies, has been object of several scientific reports. Among several published papers, we can mention the following: Mortimer (1990) in his PhD thesis depicted a comprehensive lithological and structural interpretation of the Oumé-Feterko greenstone belt region. Z. Ouattara, studied the mineralisation style of several deposits in the same and adjacent greenstone belt, including the geology and mineralisation of Bonikro (Ouattara, 2020), and is a coauthor of a petrograhyc study at the Koumbo Bocca (Gouedji et al., 2022). Inza et al (2017) published a petrography study of the magmatic rocks of the southern Toumoudi-Fetekro belt. A recent paper of Hayman (2023) summarises the geology of the Tuomoudi greenstone belt supported by extensive geochemical and geochronological data.

As a summary of the previous exploration and research work, the mineralisation at Kokumbo hill and the surrounding is related to veinlets and sheeted veins of auriferous quartz (whitish, oxidised and smoky), in association with carbonates and sulphides (mainly pyrite, pyrrhotite, arsenopyrite). The host rock at the Kokumbo mine is represented by altered basalt-dolerite; this unit seems to control the stretch of the mineralisation with NNW-SSE orientation. Gold mineralisation also occurs associated with quartz veins and veinlets crosscutting younger granitoids and the intruded volcano-sedimentary rocks; the veins are multi-stage.

In addition to the mineralised veins, for which the gold grade reported is generally high (up to several tens of g/t Au in reported samples), a consistent gold content is found in lateritic and clayey regolith and eluvial soils, where the gold concentrated after leaching of the rock-forming minerals. Depending on the bedrock lithology, in the area from the Kokumbo hill down to the Kimoukro property, the mean thickness of the regolith is about 15 m, with peaks of over 30-35 m. The central part of the Kimoukro property is enclosed in the soil anomaly >100 ppb Au soil sampling competed by previous exploration companies; values are confirmed by K-mining sampling. Such anomaly stretches over 2 km depicting a broad WNW-ESE main trend, and minor NNW-SSE enlargements.

Near the SE corner of the Kimoukro permit boundary, soil anomalies >50 ppb Au are reported. Samples from rocks chip in outcrops come from metavolcanics and shists; in few cases, hi-grade quartz-tournaline veins are reported; milky quartz veins may host high grade mineralisation as well.

The following maps extracted from the mentioned published reports, provide examples of the historical exploration data within and near the boundary of the Kimoukro project.

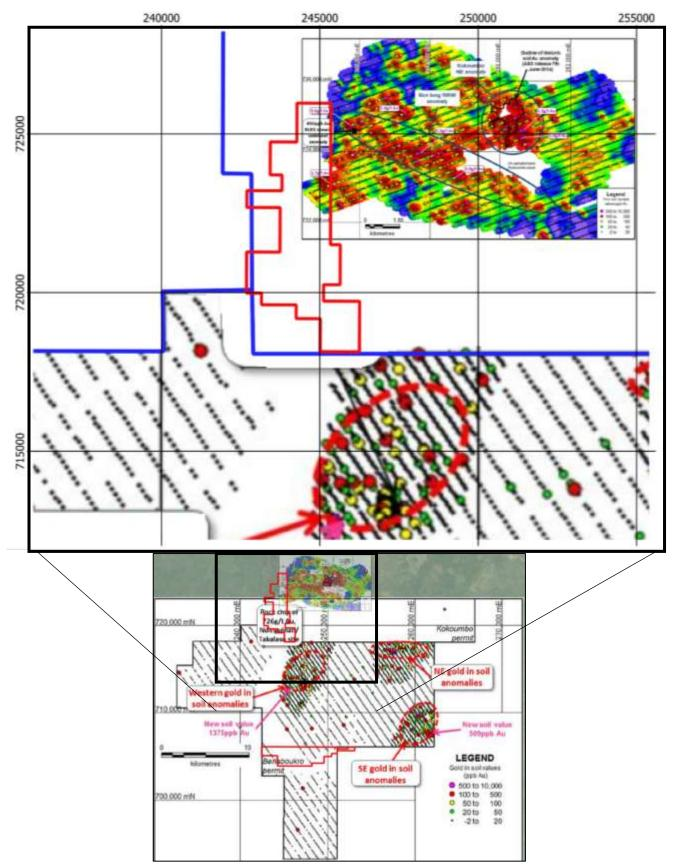


Figure 6–6 - Soil anomaly maps near the Kimoukro project (data from PDI ASX announcements of 21/09/2016 and 2/02/2017).

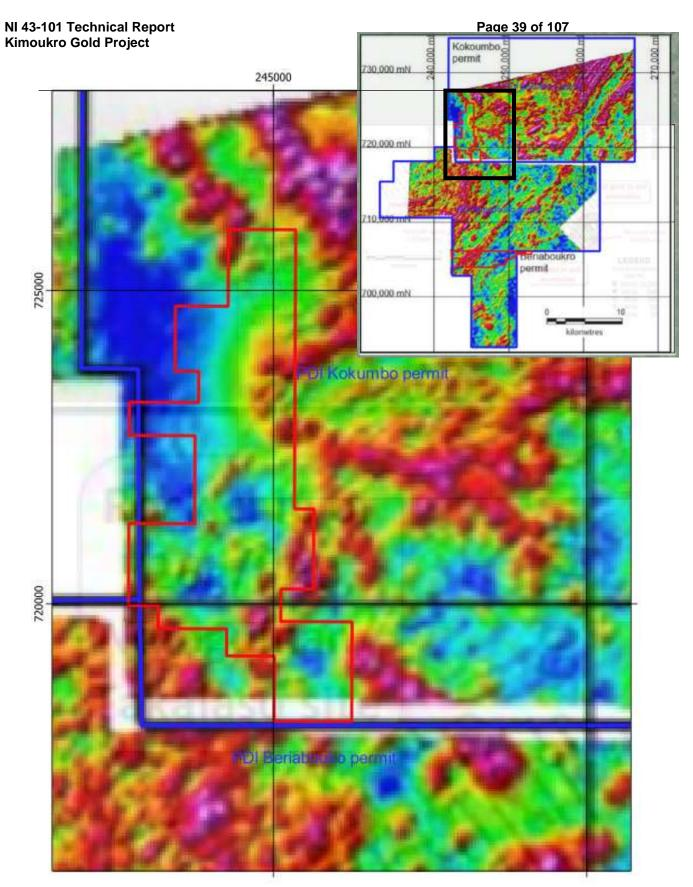


Figure 6–7 - Aeromagnetic survey reprocessed in 2016 by PDI (after PDI announcement of 31/01/2017).

6.3 Recent Artisanal Mining activity in Kimoukro permit

The activity of the artisanal miners (*orpailleurs clandestins*) is well documented over the last 20 years and it became very flourishing in the Kimoukro property in the last five years.

In June 2019, when the author (D.F.) visited the site for the first time; the artisanal miners' activity was mainly concentrated in the center of the present license area, close to the village of Kimoukro. During the following years, the artisanal mining expanded more than 700 m northwards. In May 2022, more than 300 artisanal miners were working in the area, and scattered shacks and even a market, were present. It is worth to mention that the artisanal miners noticed the exploration activities through time, and in particular, the soil sampling campaign done in 2019 by K mining; they expanded quickly to cover the sampled area and behind, cutting trees and making room for their mining works, which lead to a complete deforestation of the norther portion of the sampled area, a great number of prospecting holes, exploited pits, washing pods, resulting in very uneven terrain. This uncontrolled expansion of the illegal mining was progressively increasing the risks and the dangers for the farmers and the local population, other than rising serious environmental concerns. The same happens country-wide. Monitor study have been carried out to understand the impact of the artisanal mining for health, environment and social point of view (e.g. Ahoussi et al., 2020; Sylvain et al., 2020), and a police force to fight illegal mining (unités de lutte contre l'orpaillage illégal) was formally established in 2019. In this frame, a police operation was done in November 2022 at the Kokumbo and nearby areas, which included burning some facility and equipment. Few officers an several miners resulted injured and five miners died, as reported in the media https://www.linfodrome.com/societe/81546-lutte-contre-l-orpaillage-illegal-plusieurs-(e.g., morts-dans-des-affrontements-a-kokoumbo-la-sous-prefete-exfiltree; accessed 10/06/2023).

As a consequence, the illegal activity within the Kimoukro boundary was very reduced at the visit of the project, in March 2023: most clandestine miners were hiding, and only a few dozens of illegal miners were present and actively working, in the north-western part of the project area. Remnants of burned equipment and abandoned working sites prevailed in the norther part of the actively exploited zone; the market and the camp were dismantled.

The artisanal mining in the area is, and has been, focussed on alluvial soil/laterite, regolite and vein exploitation. The water needed for the activities is pumped to the pods from the Bandama river.

The soil is extracted from small pits randomly placed, and expanding progressively; in some case the miners follow the quartz concentration in the regolith and empirically look for enriched horizons. The depth of the excavation, which is entirely by hand, reaches 6-7 m in some of the wider pits, the surface of which is on the order of 2000 m². The soil/regolith is washed using carpets placed on small washing devices, by the excavation pits, or in washing spots serving several diggers, and using rudimental motorised tools. The water is added to separate clay and sand fractions from the ore; free gold is normally present and well visible. The ore is thus concentrated and gold is usually extracted at the site using mercury amalgamation and liberated by heating on bonfire. Miners put effort in recovery the mercury for reuse. The other exploitation occurs at greater depth in shafts reaching the solid rocks. Many shafts were visible at the time of the visit, the author counted over 30. According to the local miners, most of the shafts are 1.0-1,5 m wide and reach some 15 m of depth, where the rock becomes harder and not diggable by hand. Nevertheless, a couple of shafts where as deep as 40 m, and quartz veins and hard rocks were recovered from there. Wood reinforcements are used to stabilize the hole, and rudimental tools are used to extract the ore and bring to the surface. Horizontal excavation at depth is limited to few meters, as the mining method is completely by hand and in poor safety conditions, with no planning and no direction.

The ore from rocks and veins is tested with hand crushing and panning at the site; when it is believed to host gold, virtually all the rock ore is transported for milling and processing to the facilities at the nearby village of Kokumbo.

The reject from the excavation and from the soil washing, is released at the working spot. The expansion of the illegal miner's activity led to a massive reworking of the top soil for 1 to 4 m of thickness, as clearly visible in an area of over 20 ha within the property.



Figure 6–8 - Artisanal miners' activity in the project area at March 2023. A: washing and excavation facility, soil and saprolite. B and C: shafts and trenches to mine quartz veins (depth of 15-20 m); D: former central area of the mining camp, former market. E: washing with a mechanised tool. Note the thickness of reworked soil.

6.4 Recent history of the permit

Before November 2022, the former owners of the Kimoukro permit were DBD International, an Italian-Ivorian company, and Mr. Benjamin Dje, a private person. The latter was the holder of a 13 ha and a 25 ha artisanal-type exploration permits (in green in fig.6.2). DBD International was the holder of n.4 semiindustrial exploration permits (blue in fig. 6.2), that consisted in three licenses of 100 ha each one and one 40 ha license at the top north.

In November 2022, DBD International and Mr. Benjamin Dje merged in K-Mining sarl, a private Ivorian company incorporated in Abidjan (the current Owner), and subsequently the Ministry issued the presentday exploration boundary (dashed red line in fig. 6.2), which included all the previous areas, with granted right of priority, being the sole companies actively exploring the area in the last years.

According to the Ivorian Mining Code (LOI n. 2014-138, March 24th 2014), K-Mining applied for the exploration permit in November 2022 by fulfilling the requests set forth in the Article 19, concerning the provision of information on previous experience in the mining sector, the indication of the Exploration Manager and the disbursement of the financial deposit established by Ministerial Decree.

The exploration activity concluded by DBD and Mr. B. Dje are treated as K Mining exploration; details are presented in chapter 9.

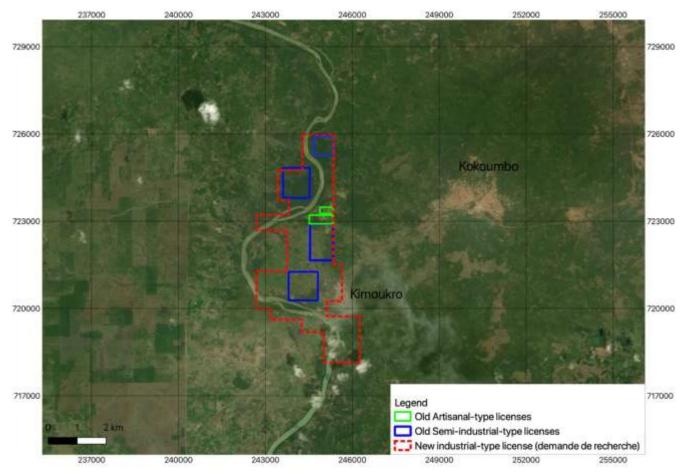


Figure 6–9 – *State of the licenses before November* 2022. *Semi-industrial and artisanal-type exploration permits (in blue and green). The dashed red line represents the perimeter of the present-day industrial license.*

7. Geological Setting and Mineralization

7.1 Regional geology

West Africa, with presently approximately 10,000 t of gold endowment, is one of the world's greatest gold provinces and the largest Paleoproterozoic gold-producing region.

Most gold deposits are concentrated within the 2.25-2.2 Ga greenstone belts of the Man-Leo shield, forming the southern part of the West Africa craton, which includes Ivory Coast (Goldfarb, 2017).

The Man-Léo shield of the West African Craton is made-up of an Archean domain to the west (Man-Kenema, 3600-2500 Ma), and a Paleoproterozoic domain to the east (Baoulé-Mossi, 2500-1800 Ma); the two domains are separated by the Sassandra fault system (Bessoles, 1977).

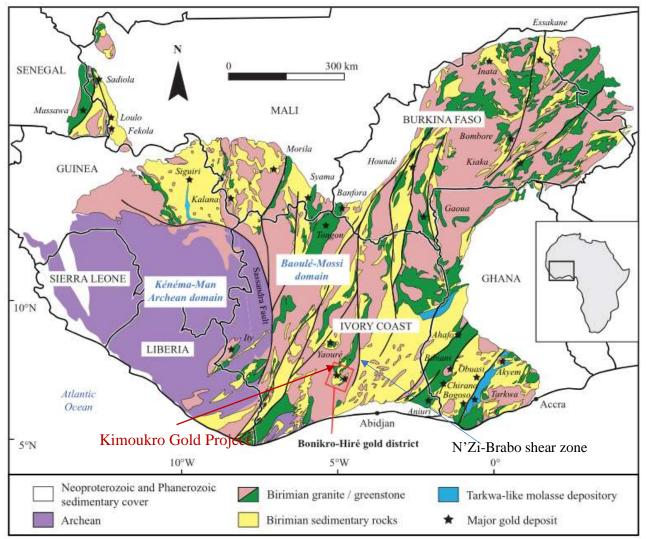


Figure 7-1 – Simplified geological map of the southern part of the West African Craton. The Kimoukro Gold Project is in the Bonikro-Hirè gold district. Map adapted from Masurel et al., (2019).

Birimian (from the Birim River in Ghana) is the classical name for the Paleoproterozoic rocks of West Africa, including the Baulé-Mossi domain. Eburnean and Birimian orogen, from the names of the main Supergroup or the regional collisional orogeny, are two terms used in literature to describe the West Africa Paleoproterozoic accretionary-collisional orogenic belt, known as Baoulé-Mossi domain. The

latter extends for at least 2,2 million km², encompassing Guinea, southern Mali, Ivory Coast, Ghana, Burkina Faso and western Niger, as well as the Kéniéba (Mali-Senegal) and Kayes (Mali) inliers. The size of the orogen is at least of the same order as that of the European Hercynian orogen. A recent paper of Grenhol et al. (2019) provides a comprehensive interpretation of the Birimian (Eburnean) orogen. Accordingly, the latter was "driven by largely continuous NW-directed indentation during regional convergence, which affected an initially elongate volcanic arc system". This indentation implies local structural complexity, and diachronous periods of extension and compression, and changes in the style and composition of intrusives and supracrustal successions during the orogeny evolution, with variations in space and time of structures and magmatism. An important inferred step is the change from continentarc collisional systems to more defined continental collision, where the landmass in between the Archean shields experienced exhumation and contemporaneous deposition of widespread submarine to aerial volcano-sedimentary sequences. The rheological change associated to the consumption of oceanic crust and related cover, and the exhumation of granitized crust, in a context of continuous tectonic convergence, can explain the onset of a dominant strike-slip tectonics, local extensional domains, and overthrusted limbs.

Alternative model for the geodynamic and structural evolution of the Baulé-Mossi domain exist: i.e., Vidal et al. (2009), among others, propose structural models of domes and basins set up by gravity and vertical tectonics during the geodynamic evolution of the Eburnean.

A variety of local complexity can lead to the differences on the polyphase deformations recorded by Birimian rocks; this also may depend on the different position in the structures, different strain ratio, rheological conditions, and so on. However, three main tectono- metamorphic phases (respectively, D1, D2, D3) are commonly described in the central Baoulé-Mossi domain (e.g. Billa, 2005, Milesi at al., 1992), as summarised in the next paragraphs.

D1 Deformation phase

Ca. 2120 Ma. SE-NW continental convergence, closure of the existing oceanic domains, arc-back-arc systems and related intrusive and volcano-sedimentary rocks. Thrusting at the block edges is accompanied by amphibolite (and locally, granulite) phase metamorphism, and associated (syn-D1) magmatism; the intrusions become progressively more calc-alkaline, and volcanism more felsic.

D2 – **D3** Deformation phases

Ca. 2100 Ma. The convergence continued in a NW-SE to NNW-SEE direction, similar to that of phase D1. The style of D2 deformation is, however, very different, being marked by the development of regional, mostly sinistral, strike-slip structures, which often reactivated earlier structures and are locally associated with SE-verging thrust zones.

A **D3** deformation phase is best described as progressive, late-stage D2 deformation, with a change of tectonic convergence to a SW-NE direction. NE-SW dextral strike-slip faults, and as a deformation phase which is coeval or late, in respect to the associated magmatism.

The metamorphism associated to D2 phase is generally weak (lower to medium greenschist facies). **D2 intrusions**

2110-2080 Ma. Among the granites and granodiorites considered as synchronous with the D2 deformation, two types of intrusion of different geodynamic significance are recognized: it is

- The leucogranites, present mainly in the Comoé Basin (Ghana, Ivory Coast) and Ferkesedougou Basin (Burkina Faso, Ivory Coast), in a context of crustal melting on thick crust;

- The Iate-D2 calc-alkaline granites and monzogranites in the southern Siguiri Basin (with Au-Cu mineralization in porphyry-like setting) and western Ivory Coast (Ity deposit?), emplaced in a subduction-type context.

Finally, localized granitic intrusions (Guinea, Ivory Coast) occurred in the final stages of the D2 deformation (syn-post D2; i.e., Bonikro granodiorite, Masurel et al., 2002b) and locally show an alkaline trend, thus suggesting progressively more important crustal contamination.

A further deformation phase, **D4**, is related to much later accommodations and is represented by throughgoing faults.

Gold mineralization occurred in separate stages through time, and in relation to the local geodynamic accidents. Most gold deposition occurred between 2100-2095 Ma, subsequent to the strike-slip tectonics, and high-K plutonism following the continental collision, which is at the end of the orogenic evolution (D2 and D3 deformation events). Indeed, the mineralisation styles of the Birimian gold deposits are best described as shear-hosted greenstone, or orogenic (lode) gold type; however, significant examples of different style of mineralization are known, including carbonate-host, paleo-placer, and porphyry-skarn deposits, as well as intrusion-related gold systems within some of the greenstone belts. In this latter case, mineralised sheeted vein systems are locally present as a product of the brittle deformation during intrusions colling (Goldfarb, 2017; Masurel et al., 2022a). The gold deposits in the area of Hiré and Bonikro, up to Kokumbo, present a variety of shear-hosted gold mineralisation overprinting an earlier, intrusion-related gold deposition (Ouattara et al., 2020; N'Guessan et al., 2017; Masurel et al., 2022b). In this frame, the brittle-ductile deformation associated to the late-stage of D2 and D3 tectonic phases is one key-factor for the efficient concentration and deposition of gold in both orogenic and late-magmatic setting.

7.2 Local geology

The local geology refers to the Fetekro-Oumè shear belt, one of the greenstone belts occurring in central Ivory Coast, and delimited by faults and shear zones; the greenstones and the associated granites, are folded in upright, tight structures reflecting the compressional to strike-slip evolution of the Boulé-Mossi Domain. The Fetekro-Oumé greenstone belt stretches for some 170 km in SW-NE direction and is cut and offset by the >500 km-long N'Zi-Brabo shear zone (see fig. 7.1).

The Fetreko-Oumè greenstone belt (*sillon de Fetreko*) has been studied in detail by several authors: Mortimer (1990; 1992; 2016), provided a formalisation of the volcano-sedimentary sequence of the Toumoudi¹ volcanic group. Accordingly, the belt is characterized by pre-Birimian remnants of migmatitic gneissic and amphibolitic rocks (named Kan River gneisses), and a Birimian sequence consisting of two granitoid generations which intruded shists, metavolcanics of intermediate to acid composition, quartzites, volcanoclastic sequences. The sequence of the Toumodi volcanic group can be summarised as a pile of tholeiitic basaltic rocks, in massive to pillow-structure, and related cover of tuffs and sediments derived from volcanic rocks; the composition of the volcanic products and derived sediments, becomes acid upwards; rocks of intermediate composition are uncommon (figure 7.3). The sequence underwent lower to mid-grade greenschist metamorphism and occurs as overthrusted and folded package of greenstone belts. The younger intrusives cutting the sequence are of two main types: a biotite granite and a two-mica granite.

In a recent paper, Hayman et al (2023) propose an integrated interpretation of the Fetekro greenstone belt, which is called Tumodi greenstone belt to indicate the southern portion of the structure, west of the N'Zi-Brabo shear zone. The research fills gaps in terms of age and geochemistry of rocks (fig. 7.2). The data come from extensive geochemical sampling and radiometric dating, with a high number of samples obtained from the Kokumbo drill core.

The structural architecture of the Fetekro-Oumè greenstone belt is complex and made by multiple events. The general architecture can be explained as a NNE-SSW trending tight synclinal fold system, depicted by the volcanic and volcanoclastic sequence. The latter is in contact with the gneisses and granites of the

¹ The Tumoudi volcanic hill is located 5 km East of the Kimoukro project.

Khan Group by means of thrust faults and shear zones. Such a contact, with significant change in metamorphic grade and nature of the rocks, is interpreted as a crustal of primary regional importance; the main shear zone, the N'Zi-Brabo shear zone, has a number of anastomosing branches, with local names. These branches cross-cut and offset the syncline structure, which appears repeated.

The Kimoukro project lies on the western limb of this deformed syncline structure. Late intrusives (granitoids) are discordant with this system, but appear to be controlled by some of the pre-existing tectonic lineaments.

The geology map of figure 7.2, which is basically a lithology map, shows a silicified zone in the Permit area, which is mapped inside the volcanics and volcanoclastics rocks of the Fetekro greenstone belt.

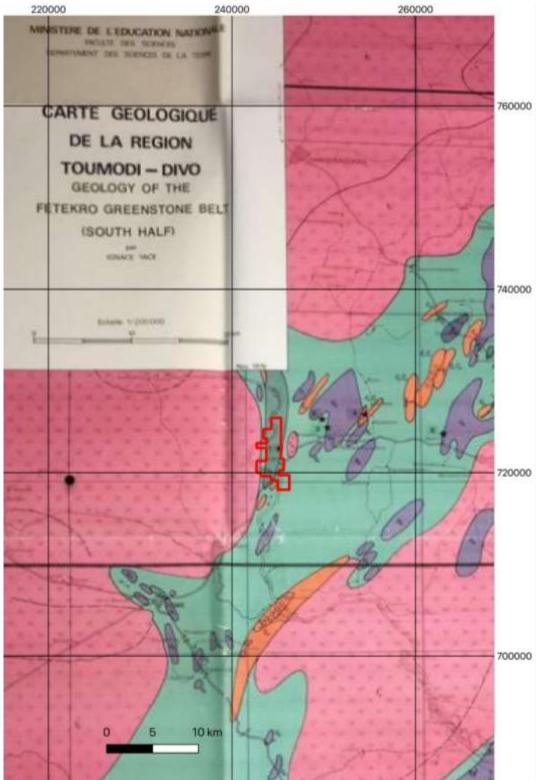


Figure 7–2- Geology map of the Fetekro Greenstone Belt with location of the historical gold findings (black stars). From Carte Geologique de la Region de Toumodi – Divo, scale 1:200.000, year 1976.

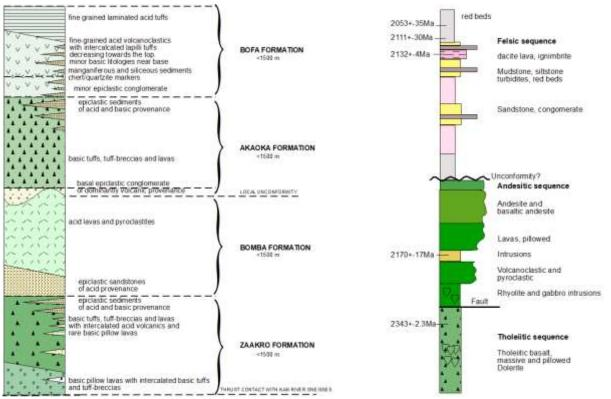


Figure 7–3 - Stratigraphic column of the Toumoudi volcanic group, according to Mortimer (1990, 1996) and Hayman (2013)

7.3 Project geology

A first attempt to draw a preliminary geological map of the Kimoukro project area was done by the authors by collecting all the information available to date. The project area is characterized by a cover of eluvial and colluvial soil, and alluvium, therefore there is relatively little information directly available due to scarcity of outcrops. Direct evidence on the local geology derives from the rock tailings from artisanal miner's shafts and mineworks, and very few natural outcrops, in the Bandama river. Additional information come from academic papers and exploration reports.

The rocks belong to the Paleoproterozoic volcanic arc of the Toumodi Greenstone Belt domain and has been divided according to the work of Hayman et alii (2023).

The central part of the license is represented by the basalts (b) of the tholeiitic sequence (ca. 2.35Ga), which is the oldest volcanic sequence of the Toumodi Greenstone Belt. Two outcrops of basalts are present along the Bandama river with NNE-SSW trend.

The tholeiitic sequence lies next to the andesitic sequence (ca. 2.2-2.16 Ga), which represents the immature or nascent arc evolution phase of the Birimian orogenesis. Here it is represented by finely bedded sandstones (FBS) of andesitic composition and massive or thick bedded andesitic sandstone (TBS) affected by greenschist phase metamorphism. Indeed, they are more or less deformed but always show a primary bedding, which is likely transposed by a first deformation D1, over a S1 foliation; this main trend is N-S and SW-NE oriented, and it is parallel to the regional and local trend of the contacts between greenstone units. The fabric is gently folded and crossed by axial plane cleavage, at right angle to the metamorphic grain.

Granitoids related to the post-orogenic magmatic events (ca. 2.2-2.07 Ga) are dominant in the northern and southwestern parts of the Kimoukro permit. Two broad groups of plutonic felsic rocks are recognized by many authors (Hayman et al. 2023 and Grenholm et al. 2019). The first group is formed by the relatively younger plutons (<2.15 Ga), that ranges from monzogranite to granodiorite in composition (for example the Anikro, Bonikro and Toumodi plutons). The intrusive granitoid (G) in the central-eastern and south-western part of the license belong to these younger plutons. The hand samples and petrography descriptions report weakly deformed, bleached granitoids, with albitic and sericitic-to white mica static replacement over feldspars; the interpreted protoliths are biotite granodiorites to granites. The alteration overprint postdates the deformation.

The older plutons (>2.15 Ga) are referrable to the diorite-tonalite- granodiorite-granites suites (Gn) and are present in the north-western and southern part of the license.

In the central part of the area, the contact between greenstones and granite is bordered by a mylonitic deformation zone; the schistose, mafic-rich rocks to the south, record localised deformation which affects at least one early foliation, and quartz-carbonate veins with sulphides. Progressive deformation was observed in thin section, suggest an evolution from ductile to brittle-ductile environment for this mylonite event, having brecciation and brittle shear deforming the mylonite fabric. The last recognized deformation is marked by kinks and brittle structures (i.e. dilation veinlets), and crosscuts all the previous structural architecture. The position of the mylonite, its general trend (WNW-ESE) and the deformation at the edges within the granite (for the limited observation to date) is compatible with a direct link with the granitoid emplacement.

Mineralised quartz veins, with variable thickness up to 50 cm (observed), are present in the Project. From the artisanal mineworks, it was possible to infer the position and trend of some veins, which strike mostly NW, with few E-W and few N-S exception. The position and orientation of the inferred veins, is in good agreement with the structural framework inferred from the geophysics.

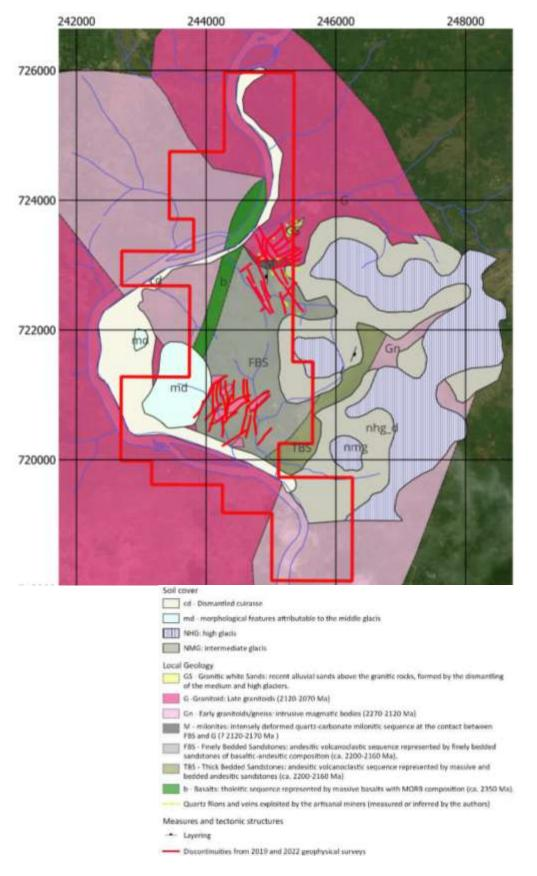


Figure 7-4 - Preliminary geological map of the Kimoukro project area

8. Deposit Type

Several gold deposits exist in the Fetekro-Oumé shear zone; in the southern zone (Bonikro-Hiré-Oumé-Kokumbo district), deposits totalising several million ounces are located within 40 km radius. One common character for all the deposits, is the proximity to the contact between greenstones and granite-gneiss complex. The common description for the deposit fits a shear-hosted, orogenic mesothermal system, where the bulk of the mineralisation occurs as main gold lodes in form of single or anastomosing veins. The veins mostly formed in brittle-ductile conditions, and in a relatively short time spam. In few occasion, a younger mineralised sheeted vein system exists. However, despite the short distance and similar geology, substantial peculiar differences exist, highlighting the impact of host lithology and the contribution of intrusive emplacement, to the gold mineralisation. The gold deposits in the area of Hiré and Bonikro, up to Kokumbo, present a variety of shear-hosted gold mineralisation overprinting an earlier (late Eburnean), intrusion-related gold deposition (Ouattara et al., 2020; N'Guessan et al., 2017; Masurel et al., 2022b).

In this frame, the brittle-ductile deformation associated to the late-stage of D2 and D3 tectonic phases is one key-factor for the efficient concentration and deposition of gold in both orogenic and late-magmatic setting

Referring to the historic Kokumbo mine, adjacent to the Project, the mafic metavolcanic and derived metasediments have been subjected to extensive alteration processes, including chloritization, sericitization, epidotization, carbonation, sulfidation, and silicification through hydrothermal veins. These alterations have contributed to the concentration of sulphide gold mineralization at Kokumbo. The sulphide mineralization within these metabasites is primarily syngenetic and can also be found as late epigenetic veins consisting of quartz and calcite. The main metallic minerals associated with the mineralization at Kokumbo, are pyrite, arsenopyrite, and chalcopyrite (Gouedji et al., 2022).

To the extent of the current knowledge, the Kimoukro Project presents mineralisation style in agreement with the general model described for the adjacent property. The gold mineralisation is known in form of through-going veins striking with different orientation, and crossing all the rock types; evidences of polyphase mineralisation have been found.

Supergene gold mineralisation also occurs in regolite horizons, either in remnants of laterite, eluvial soils, and in argillic-altered saprolite.

9. Exploration

Since 2019, the former owners, DBD International and Mr. B. Dje, started regional and Property exploration, with field focus where the artisanal miners' activity was well developed. The exploration activity included:

- **Remote sensing**: Radar images elaboration for the main structural lineaments assessment and multispectral optical images analysis on a 500km² survey area at 1:50.000 scale.
- Soil sampling: Systematic sampling of the soil cover and laboratory analyses.
- **Rock sampling:** Collection of rock samples from the artisanal miners' shafts and holes; a selection was submitted to geochemical and petrographic and electron microscope analyses.
- Geophysic survey (Induced Polarization and Resisitivity): The IP/Resistivity survey was carried out over two different sub areas inside the Property and consisted of:
 - Area north n. 14 lines of pole-dipole profiles, oriented ca. N90°, with a cross-line spacing of 100 metres (12.47 line km); the areal coverage is approximately 1.3 km²;
 - Area south n.10 lines of pole-dipole profiles, oriented ca. N90°, with an across-line spacing of 100 metres (9.37 line km); the areal coverage is approximately 0.85 km².

9.1 Remote sensing imagery

In December 2021, Geofield srl (Italy) completed a satellite remote sensing data based on Landsat 8 and Sentinel 2 images (Iandelli, 2022). The study included regional morphometric analysis of drainage and tectonic lineaments (12.000 km²) from active remote sensing (radar), and the color composites, PCA and band ratios for a more restricted area (90 0km²). A 30-metre resolution Digital Terraine Model (DTM) was obtained from the SRTM NASA/NGA Mission, tile "n06_w006_1arc_v3.tif" (through USGS EarthExplorer tool: <u>https://earthexplorer.usgs.gov/</u>). The datum was filtered by using the r.denoise (smooths/despeckle) algorithm for noise reduction (Sun et al (2007).

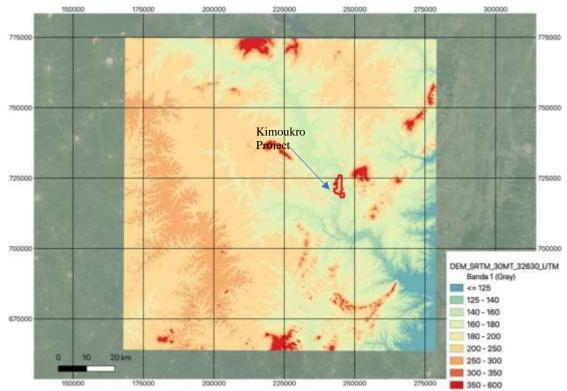


Figure 9–1 – DTM obtained from satellite imaginary (approximately 12.000 km²) with 30m ground resolution.

9.1.1 Morphometry from DTM

A total of 1.765 morphological lineaments of different type were extracted from the DTM; the linear features show W-E and NW-SE preferential alignment. Fold closure, and intrusive-related circular forms, were recognized and classified in a GIS system.

The morphometric features are consistent with the geological setting of the area, and fit the regional lineaments. In particular, the major structures (N'Zi-Brebo shear zone, the contacts between greenstones and granite-gneiss complex, are imaged. For the Kokumbo-Kimoukro area (fig. 9.3), a high number of E-W trending structures are highlighted; they correspond to through-going faults and trend of some late-kinematics intrusive.

Figure 9.4 shows a comparison with the geological map from Masurel et al. (2022b).

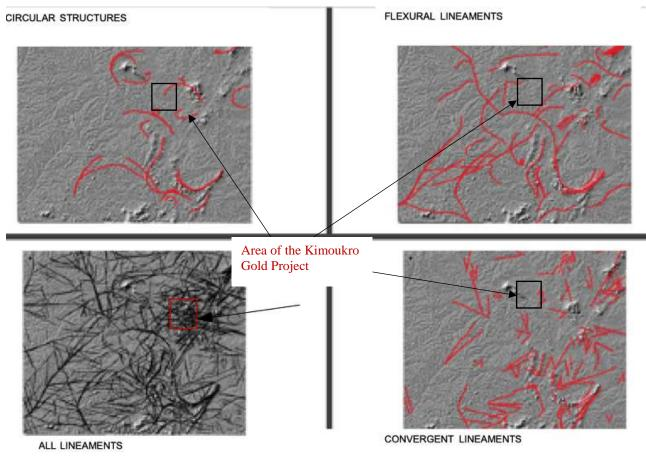


Figure 9–2 - Structural lineaments from DTM – regional view

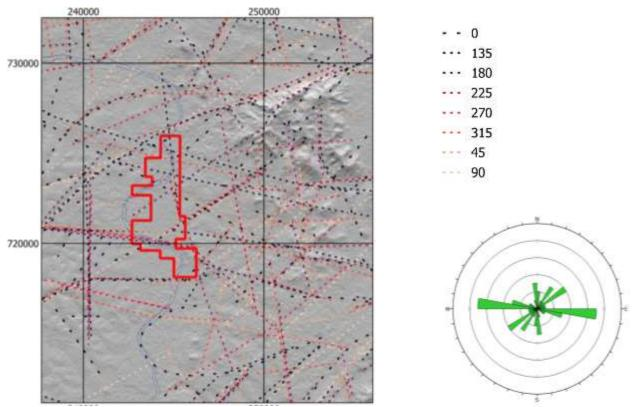


Figure 9–3 – Detail of morphometric lineation from different angles in the Project area, and rose alagram of the structural lineaments

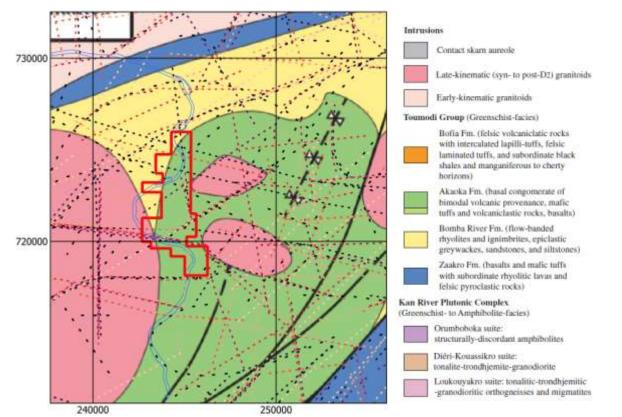


Figure 9–4 - Geological map (modified from Measurel et al., 2022b) with the structural lineaments from DTM.

9.1.2 Landsat 8 and Sentinel 2

The Landsat 8 scenes used for the regional study were the following:

LANDSAT_PRODUCT_ID	DATE ACQUIRE	SCENE CENTER TIME		
LC08_L2SP_196055_20200428_20200820_02_T1	2020-04-28	10:33:19.9041040Z		
LC08_L2SP_196056_20200428_20200820_02_T1	2020-04-28	10:33:43.8163230Z		
LC08_L2SP_197055_20190228_20200829_02_T1	2019-02-28	10:39:42.4524159Z		
LC08_L2SP_197056_20210321_20210401_02_T1	2021-03-21	10:40:13.9991400Z		

The Sentinel 2 scenes used to cover the detailed area were the following:

PRODUCT_ID AND TYPE	DATE ACQUIRE	SCENE CENTER TIME
L1C_T30NTN_A024172_20200207T105758	2020-02-07	10:42:11.024Z
L2A_T30NTN_A024172_20200207T105758	2020-02-07	10:42:11.024Z

The scenes were preprocessed according to the following operations:

- Conversion from digital values (DN-Digital Number) to reflectance (TOA- Top Of Atmosphere)
- Atmospheric correction
- Pansharpening

With different combinations of RGB color bands of the Landsat 8 images, different areas can be identified:

A, B, E = soils

C = river terraces and meanders

D marks burned spots where artisanal mining is present




Figure 9–5 – Landsat 8 color composites.

Gold-bearing rock samples and the historical gold findings are highlighted by similar spectral response (small areas in yellow/green) in the color composite L8 7/6/2.

The PCA analysis on the Sentinel 2 image shows that the location of the different spectral responses (Blue/Cyan Vs. Red/purple) is consistent with structural lineaments extracted from DEM

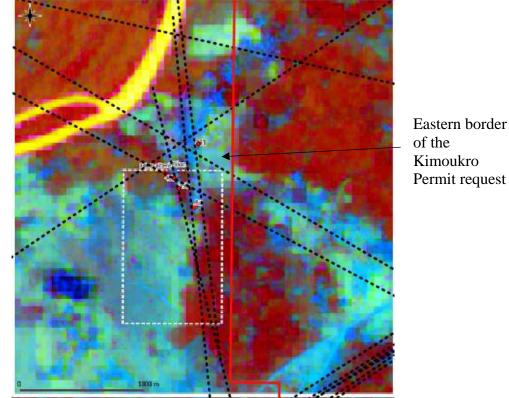


Figure 9–6 – PCA4/PCA3/PCA2 from Sentinel 2. Insights on the Property with the location of the gold bearing rock samples and the structural lineaments from DEM.

9.2 Soil sampling

The soil sampling campaign consisted in systematic sampling using a 150 m spaced grid; the most favorable area was subsequently sampled on a 30 m spaced grid.

A total number of 750 soil samples were collected and covered a total of about 160 ha; three areas have been sampled separately. The northern areas highlighted a broad gold anomaly, the southern one, 50 ha wide, did not produced any significant result. It is worth to mention that almost all the soil samples in the southern area were collected in recent clayey alluvial cover, not favorable for this prospecting method; this means that the lack of results appears to be related to the limits of the method and not necessarily to the lack of mineralized rocks underneath.

The methodology used was documented with pictures and described in an internal correspondence report. The sampling points were recorded by using a handheld GPS, and marked in the field with a flag.

In the author's opinion, the method is acceptable, giving the type of sampling, and the early stage of the project.

The soil samples are extracted by means of a manual auger drill, depth of sampling was between 0.35 and 1.50 m. Part of the samples have been collected in the area where active artisanal work was in place; in this case, the samples have been then collected in undisturbed ground, avoiding reworked material. In the norther quarter of the sampling grid, soil samples have been collected in virgin ground.

No Qa/QC have been introduced by DBD, so the QC of sample batches only rely on the lab internal QA/QC. Given the limited amount of work done and the early stage of the exploration, the QP opinion is that this is acceptable.

The gold content in the soil samples ranges from 2 to 2500 ppb.

In April 2023, by request of the QP, 64 additional soil samples were collected within the anomaly area. QC samples introduced are two blank samples obtained from barren granite sand, as well as three field duplicates quartered in the field from the parent samples.

The sample assays not only confirmed the previous information with a very good approximation, but also confirmed the continuity of the anomaly outside the previously sampled area.

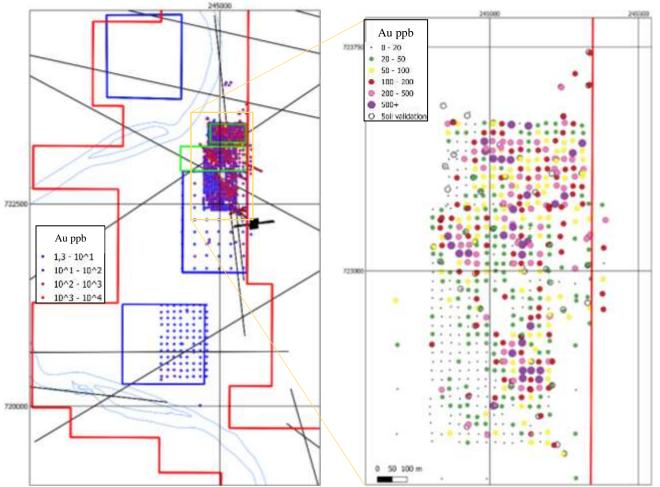


Figure 9–7 - *Extension of the soil sampling. The blue and red rectangles refer to the previous exploration permits. The map on the right shows the samples color-coded by assay received; the validation samples collected in March 2023 are shown.*

Ordinary kriging interpolator was used to produce a continuous gold anomaly map in the densely sampled area; in order to avoid excessive bias, the exercise was limited to the 30 m grid area.

The gold anomalies have elliptical shape with a maximum exceeding 2.000 ppb and wide areas over 100 ppb. The anomalies appear elongated according to the trend of the main structural lineaments identified by the remote sensing imagery, and confirms the historical soil anomaly (refer to fig. 6.6).

The anomaly zone is open to the north side and to the west, while the south edge shows a quick decrease of the soil values, with a NW trend. This trend has similarities with the structure map highlighted by the IP survey, and can be the effect of a depressed area, where colluvial/alluvial cover is present. More data are needed to provide a valid answer.

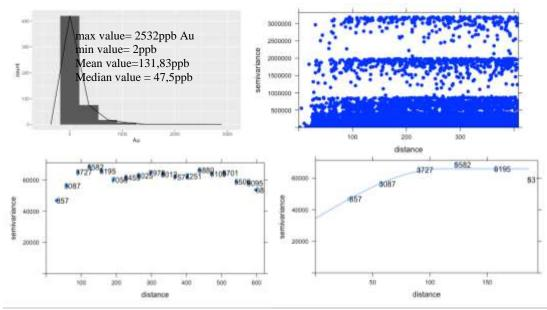


Figure 9–8 - descriptive statistics and variography for the soil anomaly map

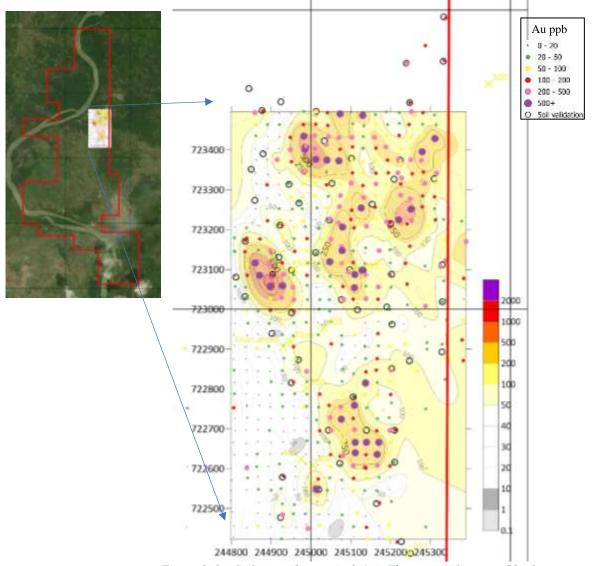


Figure 9–9 – Soil anomaly map (ppb Au). The contour lines are 50ppb.

9.3 Rock samples analyses

Selected rock samples have been submitted to laboratory (Bureau Veritas in Abidjan) for multielement and fire assay. They have been also cut and studied in thin sections with both optical and electronic microscope; SEM diffraction analysis was done on selected spots.

During the site visit in March 2023 the authors sampled additional rocks from the artisanal miners' holes; the samples have been studied in thin section and over binocular microscope, and analyzed by handheld XRF (Bruker's S1 TITAN Handheld XRF Analyzer). The latter provides expeditive semi-quantitative results and it must be highlight that the results obtained are here intended only as a reference for further exploration, but do not provide acceptable analytical data for the purpose of a 43-101 report.

The location of the rock samples is shown in fig. 9.10.

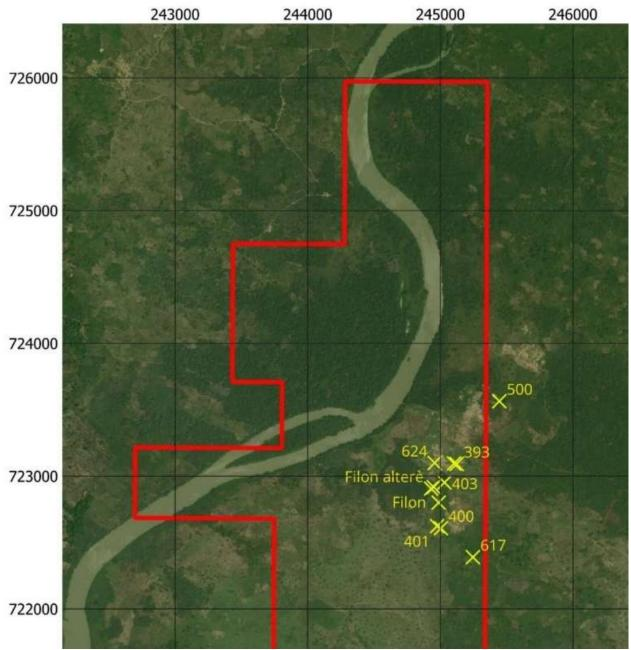


Figure 9–10 - *Location of the rock samples collected and mentioned in the text.*

9.3.1 Petrography and SEM study

Petrographic analyses were conducted on 3 rock samples at the University of Siena by specialists (Università di Siena, 2023).

The point 393 marks a 30 m deep shaft actively worked by artisanal miners; several rock samples have been collected from there at all visits at the site, therefore, they represent different depths along the same mineralised structure zone. Optical microscopy and SEM study, as well as Fire assay, have been carried out on these samples as shown in table 9.1.

Sample code	Туре	Analysis
393	Pulp	SEM
393 bis	Pulp	SEM
393	Rock	Optical microscope +SEM
393A	Rock	Optical microscope +SEM
393B	Rock	Optical microscope +SEM
500	Rock	Optical microscope +SEM

Table 9–1 - Rock samples and study completed

The rock pulp of sample 393 was quartered from the material used for fire assay, which reported 28.4 ppm Au. The following SEM images (fig. 9.11) show the presence of a native gold grains associated with quartz. Further evidences of gold are in association with pyrite.

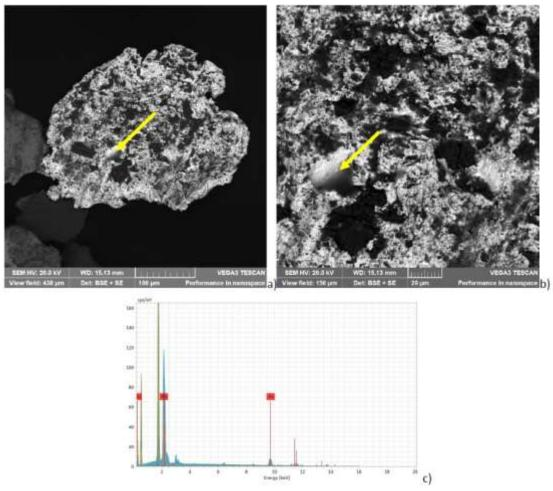


Figure 9–11 – SEM BSE images and spectrogram showing a native gold grain (20x20µm) associated with quartz on the sample 393 (rock pulp).

The spectra on sample 393bis revealed also the presence of Iron, Copper and Lead sulfides, but no gold occurrence.

The sample 393 (rock) is a quartz-mylonite with a S1 schistosity marked by Biotite and Muscovite, deformed in S-C structures by a S2 cleavage indicating an apparent dextral shear.




Figure 9–12 - Thin section observed at optical microscope of the qz-mylonite (sample 393 rock)

The sample 393A is a quartz-mylonite with boudined, highly deformed quartz and carbonate veins. A crenulation cleavage, which cuts the main schistosity is also observed. The greenish/brownish domains are made of biotite and white mica, alternates with carbonate, albite and quartz.




Figure 9–13 - Thin section of the sample 393A observed at optical microscope.

Lead and Zinc sulfides were detected on target points analysed by electronic microscope (SEM), along with native gold particles.




Figure 9–14 - SEM BSE images on sample 393A. Native gold particles (7 to 25 µm) has been detected (in b) and c)).

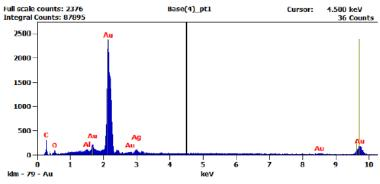


Figure 9–15 - EDS spectrum of the gold grain in fig. 9.14c.

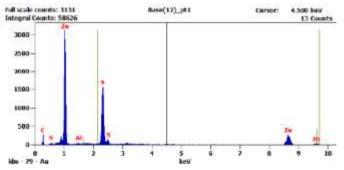


Figure 9–16 - EDS spectrum of the Sphalerite grain in fig. 9.14d.

Sample 393B is at the contact between the quartz-mylonite and the granitoid. The thin section at optical microscope shows the two different domains. The SEM analysis shows the presence of Galena and Sphalerite; no gold was detected in the studied thin section.




Figure 9–17 – *Sample 393B; the contact between pinkish granitoid and greenish foliated ?metavolcanoclastic is visible. A: sample with cut line for thin section. B, C: microphotographs, transmitted light, Nicols X, and Nicols //, respectively.*

The sample 500 is a quartz vein medium to coarse grained with ribbon texture. Very fine-grained quartz recrystallised at the borders of the first-generation quartz crystals. Biotite inclusions in the quartz crystals is folded. Small crystals of native copper and pyrite have been observed by SEM analysis, no gold was detected.



Figure 9–18 - Thin section of sample 500.

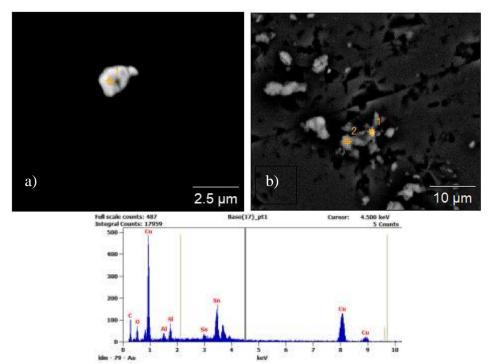


Figure 9–19 - SEM analyses of sample 500. a) native copper grain, b) pyrite grains in quartz matrix.

In March 2023, additional rock samples have been collected and a petrographic study was completed by the author. The following table 9.2 provides a description of some studied thin sections.

	Inequigranular, medium-grained allotriomorphic/idiomorphic rock; C.I. 5%.		
sample 111	Main phases: Plagioclase (subtabular, zoned continuously, rhythmically or in sectors, with alterations in Wm+Ep also incipient, especially in the cores); Quartz (anhedral, also as polycrystalline patches, exhibiting wavy extinction and subgrains); Microcline (anhedral, interstitial to other phases, perthitic); Biotite (variously deformed green lamellae, also present in clots, including acicular rutile and zircon undergoing dissolution of granular titanite); rare acicular green amphibole (possibly weakly alkaline, associated with Biotite), and diffuse Alunite.		
main phases	Qtz, Pl, Kfs, Bt, Aln, Cam, Opm, Ttn, Rt, Zrn S: Wm, Ep, Chl		
Probable protolith	Bt-Monzogranite ± deformed		
sample 626	Extremely fine-grained, granolepidoblastic rock with "phantom" porphyroclasts pseudomorphed by Quartz-Wm±Ep (formerly Pl) Qtz±Ab, Wm, Ep, Opm, Ox/Idr, Chl		
	ultramilonite?		
sample 626b	Extremely fine-grained, granolepidoblastic rock with sporadic submillimetric porphyroclasts of Carbonate (pseudomorphs?) occurring individually or in polycrystalline aggregates with Quartz±Feldspar(Ab?)+Opaque minerals+White mica+Chlorite±Epidote (formerly igneous Plagioclase?). S1 deformed by shear. Carbonates often characterized by Oxide minerals at the rims/fractures/cleavages (Ank?)		
main phases	Wm, Qtz, Crb, Opm, Chl, Ep, Pl, Ox/Idr		

Probable protolith	Phyllite (or igneous dyke?)
sample 624	Variable grain size ranging from medium to fine, cataclastic (granoblastic due to recovery). Quartz dominates (polycrystalline with strong recovery, subgrains, and wavy extinction), associated with Plagioclase strongly pseudomorphed by cross-hatched (decussate) polycrystalline assemblages of fine-grained White mica and lamellae of White mica+Opaque minerals (likely secondary over original Biotite).
main phases	Qtz, Pl, Wm, Bt (Relitta), Ttn (su Bt) (sezione brutta con buchi)
Probable protolith	qtz-enriched cataclastic granitoid

Table 9–2 – Petrographic description of selected samples

9.3.2 Multielement analyses and Fire assays

Selected rock samples have been assayed using the commercial lab Bureau Veritas, in Abidjan. The following is a summary of the analytical results obtained.

Sample code	Туре	Method	Au ppm
Filon	Rock	Multielement	7,7
Filon alterè	Rock	Multielement	6,7
393	Rock	FA550	28,4
393_bis	Rock	FA550	29,8
393_ter	Rock	FE450	5,2
393_4	Rock	FA550	30,8
393_waste	Rock	FE450	0,09
400	Rock	FE450	0,97
401	Rock	FE450	0,72
403	Rock	FE450	5,3

Table 9–3 - Selected rock sample and gold content, by assay type

9.3.3 Hand held XRF readings

Some rock samples have been analyzed by an S1 Titan 600 portable Spectrometer. Table 8.2 shows a summary of the report readings (Au only) for gold-bearing rocks; the single readings are shown in figure 9.20.

Sample	N. Of readings	Mean Au ppm	Min Au ppm	Max Au ppm
624	16	7.8	0	15
393	10	9.2	0	36
617	11	9.6	0	16
111 (Qtz vein)	5	14.4	0	22

Table 9–4 – Summary table - handheld XRF readings on selected rock samples (Au only)

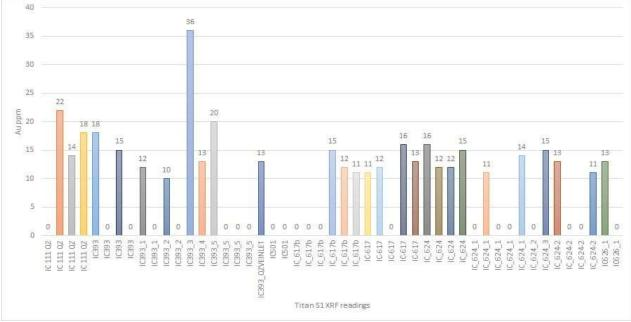


Figure 9-20 - Hand held XRF readings for selected samples

9.4 Geophysics

An integrated interpretation of the ground geophysical survey data (IP and Resistivity) acquired by two different Ivorian companies were carried on two different areas of the Kimoukro permit. The data are sourced from the following reports issued for DBD International:

- May 2019, Geosciences (Cd'I) Levé de Polarisation Provoquée/Résistivité effectué a Kimoukro
- <u>December 2019</u> Paolo Costantini Consulting Geophysicist 3CGeo srl (Italy) Dipole-Dipole Resistivity and Induced Polarisation survey at the Kimoukro Prospect
- <u>December 2021</u> Bureau de Recherche Geophysique sarl (Cd'I) Dipole-Dipole Resistivity and Induced Polarisation Survey at the Kimoukro Prospect
- <u>March 2022</u> Trigeo snc (Italy) Pole-Dipole IP/Resistivity Survey at the Kimoukro NE project area. Data Processing & Interpretation (by Paolo Costantini).

The survey is accompanied by a report with details on method, instruments and acquisition parameters. The data are provided either in .pdf, and georeferenced UBC grid format; the QP explored the data provided in Leapfrog 3D modeling software, and check the following statements and interpretation provided by the consultant geophysicist Paolo Costantini.

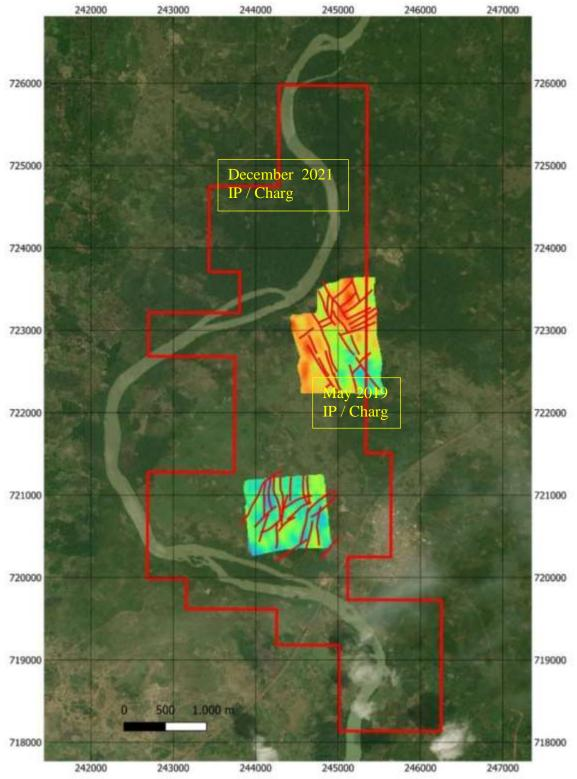


Figure 9–21 - IP/Chargeability survey of 2019 and 2021 on two areas of the Permit.

9.4.1 May 2019 IP/Resistivity survey

The IP/Resistivity survey consisted of 10 lines of dipole-dipole profiles, nominally spaced 100 metres apart and roughly oriented N80°E, for a total of 11.5 km of lines covering approximately 0.9 km² (figure 9.22). The acquisition parameters were not ideal, and the survey has been re-processed, to try reduce the bias and maximise the results.

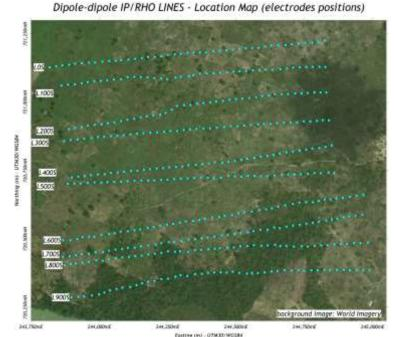


Figure 9–22 – May 2019 survey: IP and Chargeability lines layout and electrode position.

The distributions of Resistivity and Chargeability are coherent and show similar patterns. Figure 9.23 shows the slices of Resistivity and Chargeability cut through the 3D models at two constant depths (50 and 100 m) below ground level. Superimposed are the discontinuities interpreted from the geoelectrical models (striking generally NS) together with the discontinuities and the high-susceptibility bodies (TTG intrusive?). Although the two sets of structures are oriented almost orthogonally, they fit well each other.

From further processing and classification, 5 classes characterised by a specific physical signature are highlighted (fig. 9.24).

- **Classes 0 & 1**: both characterised by low resistivity (<100 Ohm·m) and chargeability, they include the thin transported cover and the first, most altered/argillified horizons of the regolith profile (saprolite and overlying facies). Unit 1 is slightly more chargeable than background, but this can be due to lithological variations more than to the presence of sulphides.
- **Class 2**: medium resistivity (100-500 Ohm·m) and chargeability at background levels. These are the top ~40 metres of the less altered bedrock, possibly including the saprock horizons.
- **Class 3**: This unit, present at the deeper levels, trending with a ~NS strike the western portion of the survey block. It has medium-high resistivity (800-1000 Ohm·m) and no chargeability response. This is likely the signal of the volcano-sedimentary sequence (bedrock).
- Class 4: ca. NS striking bedrock units, similar attitude of Unit 3 but with less continuity and stretching the eastern sector of the block. Because of its high resistivity (>1000 Ohm·m) and Chargeability (>6 mV/V) it could be interpreted as a silicified intrusive or volcano-sedimentary sequence, with sulphides. The magnetic data suggest that at least the central part of this "belt" is occupied by an intrusive body (tonalite/granodiorite?).

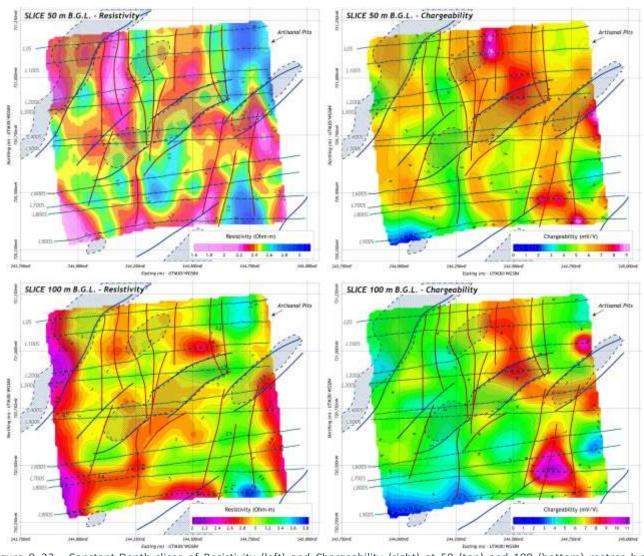


Figure 9–23 - Constant-Depth slices of Resistivity (left) and Chargeability (right) at 50 (top) and 100 (bottom) metres b.g.l. Superimposed the interpreted features: discontinuities, dark red: IP/RHO, dark blue: MAG, shaded areas: interpreted intrusive (TTG?).

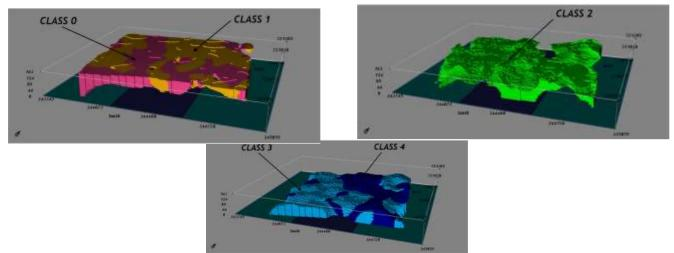


Figure 9–24 - 3D views of the Classified 3D Models.

The resulting interpretation suggests a structural setting with majority of structures N-S oriented (similar to the Bonikro Deposit structures). No direct drill targeting was advised from this survey.

It is advised that these geophysical models be counter-checked with complementary information, such as deeper soil geochemical auger survey (sampling below the transported material), trenches and/or further geophysics.

9.4.2 December 2021 IP / Resistivity survey

In November-December 2021, Bureau de Recherche Géophysique Côte d'Ivoire (BRG-CI), on behalf of DBD International, completed a new Ip/Resistivity survey, in the former artisanal exploitation permit. The IP/Resistivity survey consisted of 14 lines of pole-dipole profiles, oriented ca. N90°, with a cross-line spacing of 100 metres and totalling 12.47 km; the areal coverage is approximately 1.3 km² (figure 9.24)

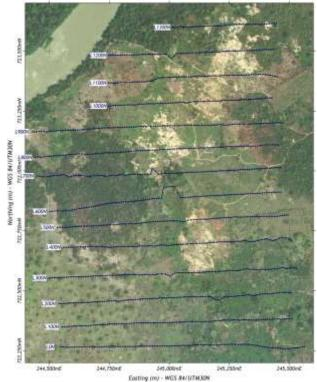


Figure 9–25 – December 2021 survey: Ip and chargeability lines layout and electrode position.

In this case, the resistivity allows for reliable lithological and structural interpretation, and a more confident imaging of the regolith profile. At the bedrock level, two environments can be recognised, a low-resistivity central zone, likely corresponding to a tectonic comminution zone (as known from a shallow hole and the artisanal workings) reasonably within a corridor of volcanosedimentary units. At the borders of this corridor, higher resistivity environments, at least on the eastern side, are likely corresponding to intrusive units (massive, or interleaved with the volcanosediments).

A cut-off value of 125 Ohm.m is used as a passage between the low-resistivity (mottled zone/saprolite/saprock) and the bedrock. Also highlighted is the presence of high resistivity horizons atop of the topographic high W and E of the NNE corridor which, reasonably, correspond to "cuirasse" (lateritic regolith) levels.

The Chargeability model does not reveal a consistent pattern, and the results, with polarisation volumes generally patchy and correlated to high resistivities, cannot be used for reliable target generation.

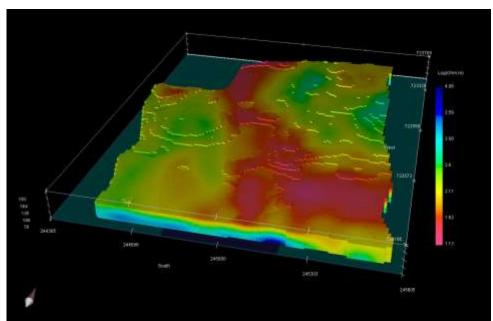


Figure 9–26 - *Three-dimensional view (looking NNW) of the volume distribution of Resistivity (Log10) after inversion (2D), and Kriging (3D).*

Qualitative analysis of the 3D model and extracted slices, allowed to generate a pattern of interpreted features (discontinuities, underlying intrusive units and lateritic regolith outcrops), as presented in figure 9.28.

Besides the central NNE-trending "Shear" Corridor (obvious target zone), at least three target zones, A, B and C, where follow-up is warranted. Unlike the shear corridor, these three target zones insist on resistive terrains, where the presence of intrusive rocks is likely and where (for rheological reasons) grades and volumes higher than on undisturbed volcano-sedimentary units (ductile) are reasonably to be expected.

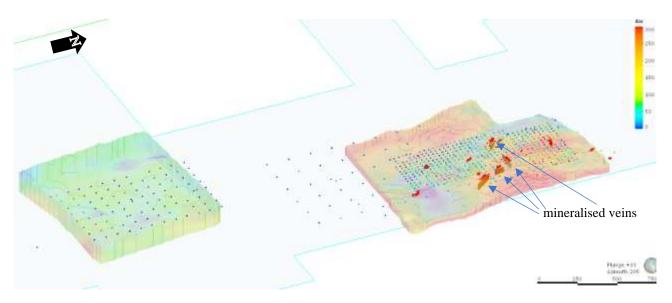
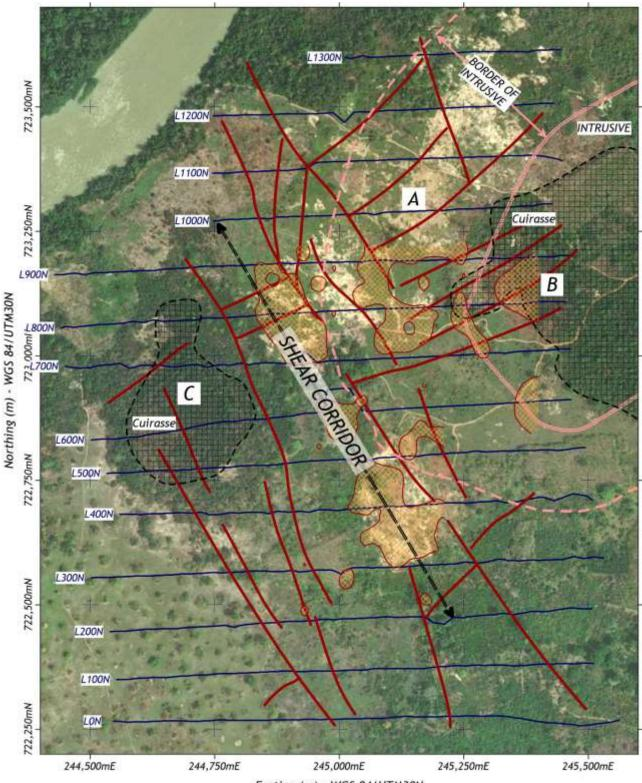


Figure 9–27 - perspective view of the permit boundary and the 3D IP/resistivity grids (colored for resistivity, same color scale). Also shown are soil data (dots color-coded for gold as per legend); the red surfaces are preliminary modelling of the veins known from miner's works.



Easting (m) - WGS 84/UTM30N

Figure 9–28 - Kimoukro Prospect: Interpreted Features, after Costantini: Discontinuities (dark red), Cuirasse (black square dash), Au Soil >100ppb (orange diagonal dash), Intrusive Limits (pink), A,B,C target zones (see text); Background: World Imagery.

10. Drilling

To date, no drilling has been completed on the Kimoukro Project.

11. Sample Preparation, Analyses and Security

The soil samples have been sent to commercial laboratories using standardised, industry practice precious metal analysis with laboratory QA/QC protocols in place.

The lab used for all the sample preparation and assays, was the Bureau Veritas at Abidjan, which is ISO certified for preparation and assays. The resulting assays are accompanied by certificates.

11.1 Soil samples

The first batch of soil samples, consisting of 53 soil samples, were prepared with method SLBHP 55: Sorting, labelling and boxing samples received as pulps (performed at Abidjan lab). Assay was done with the method AQ252_EXT: 1:1:1 Aqua Regia digestion Ultratrace ICP-MS analysis on 50 g pulp (performed by Vancouver labs).

All the other soil samples followed the same preparation: DY060: Dry at 60°C, and SS80: Dry at 60°C and sieve to -80 mesh fraction. The assay method was FE450: 50g, Fire Assay Solvent Extraction and AAS finish, all performed by the Abidjan laboratory.

11.2 Rock samples

The method used for the rock sample preparation was PRP 70 1kg: Crush, split and pulverize 1kg of sample to 200 mesh, and assay method AQ252_EXT: 1:1:1 Aqua Regia digestion Ultratrace ICP-MS (performed in the Vancouver lab of Bureau Veritas).

The FE450 method (50g Fire Assay Solvent Extraction and AAS finish, performed in Abidjan) was used for 2 rock samples; samples that exceeded 10.000 ppb were sent internally by Bureau Veritas to the Vancouver lab where the method applied was FA550 (50 g / Fire Assay by digesting an Ag doré bead / gravimetric finish).

11.3 QA/QC

Due to the discontinuous soil sampling completed to date, and the relatively small number of samples, and the spotty rock sampling completed to date on the Kimoukro project, K Mining did not implement any internal QA/QC in its sampling process and has relied on the internal laboratory QA/QC.

The 61 check samples submitted in March 2023 to test the soil geochemistry, adopted an QA/QC program that consisted of inserting one blank every twentieth sample and an in-field duplicate every ten samples taken from the same material as the primary sample. No CRM was used at this time. For best comparison, the samples have been prepared and assayed at the same lab and using the same methods: SS80 and FE450.

11.4 Sample security

Soil samples were collected in rice bags and sealed in the field; durable paper sample tags were put inside the bags; the sample number was also reported in the bag with permanent marker.

The samples were in custody of the field geologist, Roland Amani and of Mr. Benjamin Dje; once the sample number was sufficient, or at the end of a sampling campaign, the samples were transported with

private car directly to the Bureau Veritas lab in Abidjan, for preparation and assay. Grab rock samples have been submitted likewise.

All the rejects the rock and soil samples have been disposed by the lab after assay.

Pulps have been stored in the K Mining office, but are now been disposed. The pulps of the last samples collected are sored in the K Mining office.

11.5 QP comment

In the QP's opinion, the sampling preparation, security and analytical procedures and laboratory QA/QC used at the Kimoukro Project are consistent with generally accepted industry best practices in Birimian terrains of Ivory Coast, and for this style of deposit, in tropical environment.

The QP adopted industry standard use of internal QA/QC including the use of blanks and field duplicates for the 2023 check samples program.

It is recommended that EU Gold keep using the same system for all subsequent sampling campaign, ad also adopt the use of certified reference material in future sampling campaigns.

The sample rejects, or the pulp returned after the assay, should be retained for further reference. Giving the early stage of the project, the lack of the original soil samples (reject or pulps), is not a critical point at this time.

12. Data Verification

The QP is relying on this public information and announcements as being accurate and correct. However, the QP has not been able to verify the historical information and therefore the information is not necessarily indicative of the mineralisation on the property that is subject to the technical report. Data verification carried out by the QP include:

- 1 Discussions with K Mining directors, Andrea Grifagni and Benjamin Dje, and with field crew and the field geologist.
- 2 Site visit to the project including collection of 5 check rock samples and 61 check soil samples.
- 3 Auditing of the sample database received from K Mining, check of the lab certificates, accuracy of data handling and presentation.
- 4 Audit of exploration work conducted

For the audit purpose, the QP used, among other methods, QGIS and Leapfrog software, to visualize the surface geology, sample assays, and 3D geophysical data.

12.1 Audit of the database

The sample database for soils and rock chips were provided to the QP in separate spreadsheets, and shapefile points with attributes, and raster images, organised in a GIS project. They were manually checked for issues with coordinates and data entry. Within the soil database, 20 samples were without assay result, however, the accompanying certificate was correctly reporting the list of submitted samples, which wasn't including the incomplete samples. The remaining data was thought to be accurate and suitable for use.

Sample results in Excel databases were check against pdf and spreadsheets original certificates from Bureau Veritas and found to be accurately entered.

12.2 Sample Assay Verification

Five check rock samples were taken from three artisanal shafts and analysed at microscope and handheld XRF. The results of these check samples are commented in 9.3. Although semi- quantitative, the measurement indicates the presence of gold in quartz veins, and as disseminated mineralisation.

64 check soil samples, including QA/QC samples consisting of two field duplicates and two blanks, have been collected and clearly show the presence of gold mineralisation in the system on the Kimoukro Project; the obtained values are in good agreement with the interpolated soil anomaly map, and with the punctual values from previous geochemical campaign.

12.3 Audit of exploration work conducted

The digital data of the Kimoukro Project are stored in a GIS project built in QGis software. Remotesensing data have been checked in a GIS system, as well as the resulting products (i.e. DTM, interpreted lineations and so on). The data are correctly referred to the UTM geographic grid used for the sample database, and the location of all information is thought to be sufficiently accurate and suitable to use. The organization of the informative layers is not ideal as it was still referring to previously separated licenses.

It is recommended, while moving ahead with exploration, to implement a methodology allowing to store metadata more efficiently, possibly conform to the policy suggested by PDAC (2017) recommendation for digital data handling.

The geophysical data reprocessed where provided with geological interpretation and comments. The QP interviewed the author of the reports, Paolo Costantini, an experienced and well renowned geophysicist, to get more confidence on its approach and results.

The petrographic study was check by the QP by using optical microscope and stereoscope for the countersections. The personal observation is in good agreement with the description provided, and there were no important missing details to add to the description provided. It is advised that the petrographic and petrology study should always follow a new rock discovery, and intensified when more rock exposure, or drill core, become available.

12.4 Adequacy of data

Based on the results of the QP's site investigation and data validation efforts, the QP considers the Kimoukro Project sampling data, as contained in the current Project database is according to general industry accepted standards and suitable for use in the reporting of exploration results.

13. Mineral Processing and Metallurgical Testing

This section is not applicable to this report.

14. Mineral Resource Estimates

A Current Mineral Resource Estimate has not been declared for the Kimoukro Project.

15. Mineral Reserve Estimates

A Mineral Reserve Estimate has not been declared for the Kimoukro Project.

16. Mining Methods

This section is not applicable to this report.

17. Recovery Methods

This section is not applicable to this report.

18. Project Infrastructure

This section is not applicable to this report.

19. Market Studies and Contracts

This section is not applicable to this report.

20. Environmental Studies, Permitting and Social or Community Impact

This section is not applicable to this report.

21. Capital and Operating Costs

This section is not applicable to this report.

22. Economic Analysis

This section is not applicable to this report.

23. Adjacent Properties

A total of 11 small artisanal and semi-industrial exploitation permit requests, exist adjacent to the East, West and South side of the Kimoukro permit boundary, as a result of fractioning of the historical permits in 2019; the size of such permits ranges from 100 ha to 17 ha, with a smaller permit request for 4.5 ha. The permits are owned by small local companies and there is poor track record that the author was able to reconstruct.

The size of these permits is similar to those for which DBD International and Mr. B. Dje obtained the initial exploration permits, now included in the exploration permit request "Kimoukro".

No information is available for these small permits; site visits have proven the widespread presence of artisanal mining activity. The companies owning the permits (or the request of permit) are small local miners or local consortium associate.

The research permit n. 464 "Beriaboukro", covering the south border of the Kimoukro Project, is currently owned by Gold Ivoire Minerals SARL, a subsidiary of Gold Ivoire ltd, and it is an asset of Manas Resources, with major shareholders being Resolute Mining Limited and PDI in joint venture with Turaco Gold ltd. The author was unable to find any record on recent activity completed close to the K Mining permits, other than reported in section 6.2.

In 2021, LacGold Resources SARLU, a fully-owned Ivorian subsidiary of Red Rock Resources PLC, applied (1950DMCIM27/10/2022; refer to fig. 4.5) and recently obtained (13 June 2023 Ministerial Announcement) a research permit for the lease surrounding the Kimoukro property, and including the old Kokumbo mine site. No activity is reported to date.

24. Other Relevant Data and Information

There is no more relevant data or information for the Kimoukro Project.

25. Interpretation and Conclusions

The Owner, K Mining, has completed initial reconnaissance work in the Kimoukro Project, in the Oumé-Fetekro greenstone belt of central Ivory Coast. Several evidences have been collected of existing gold mineralisation within metavolcanics, metasedimentary and altered biotite-granitoids.

To date, K Mining has completed soil sampling and geophysical surveys, as well as limited geological mapping and rock study, only on a fraction of the permit area. In the central zone of the permit, gold anomaly in soil >100 ppb encompasses 50 ha and it is open to the north and west.

The data yielded from these initial surveys points towards significant potential for orogenic greenstone hosted gold mineralisation, with possible enhanced mineralisation due to intrusion contribution. Altered rock in the laterite and saprolite layers are proven to host gold, from both analytic results, and consolidated artisanal mining. The QP assisted to several washing and panning activity in different sites within the property, and confirm the presence of free gold extracted from saprolite and from eluvial layers. The presence of both disseminated and vein hosted gold mineralisation from initial petrography and petrology work, and analytical results, indicates results representative of the gold deposits found within the hosting prolific greenstone belt, including the mineralisation styles described at the adjacent Kokumbo historic mine area, and possibly with tight similarities to the mineralisation at the Bonikro-Hiré district, 35 Km SW, which are on the same structural and geological context.

The author notes however that considerable work is required by Eu Gold to outline and develop a better understanding of structural or lithological controls and the overall mineralising system before any conclusions can be drawn.

The property is underlain by metavolcanic and metasedimentary rocks which have undergone various phases of both ductile and brittle deformation, as well as multi-phase alteration, well seen at the vein walls, in most of the few samples observed. Intrusives are present and postdate an early foliation and a subsequent brittle-ductile deformation; a mafic mylonite zone is thought to mimic the intrusive contact in the central zone of the Project; thus, the mylonite is interpreted as concentrated deformation zone developed at the expensed of the host rocks (fine-grained, mafic metavolcanoclastics), with kinematics

active during the granitoids emplacement. Mineralised quartz veins are deformed by this mylonite, which in turn shows brittle progressive deformation, and it is crossed by later veinlets. Alteration observed is mainly weak to moderate silicification, accompanied by sericite, white mica, and carbonate alteration (ankerite, calcite).

Mineralised quartz-albite-carbonate veins host sulphides including, by abundance, pyrite (FeS₂), galena (PbS), sphalerite ((Zn, Fe)S), according to SEM analysis, thought this refers to a limited number of observation only. The presence of chalcopyrite (CuFeS₂), arsenopyrite (FeAsS) and molybdenite (MoS2), is inferred by optical microscope study and handheld XRF readings.

The association of alteration paragenesis, sulphide content, and the geological context, are indicative and compatible of diffused gold mineralisation.

Considering the above, the QP opinion is that there is potential for an economic gold discovery on the property. However, the author cautions that the Kimoukro permit represents an early-stage exploration program, and considerable work is needed to advance the chances of economic discovery.

25.1 Risks and Uncertainties

The QP is not aware of any significant risks and uncertainties that could be expected to affect the reliability or confidence in the early-stage exploration information discussed herein.

26. Recommendations

The initial exploration work completed on the Kimoukro gold project has proven potential for exploration and promising discoveries. In the author's opinion, the results obtained to date grant for follow-up of the exploration work.

EU Gold has commitment in investing in the Property (i.e. the four research permits owned by K Mining), an adequate amount of money within three years, as stated and scheduled in the agreement between the parts.

For the Kimoukro project, which is an early-stage exploration project, the definition of a proper exploration budget has to be done by phases, and the follow-up granted on the base of positive results. In the QP opinion, the available budget is sufficient to design a proper three-years exploration program for the Kimoukro project, including the expenditures for the logistics and camp setup, and grant sufficient exploration budget for reconnaissance in the other permits.

Historical data, as well as artisanal mining activity, are important source of data to be considered for the prospecting and exploration activities; a good mapping of the artisanal mineworks, shafts, and all the collectable information, is absolutely advised.

Key point to focus during the next phases should include not only the surficial expression of the mineralisation, in the supergene enriched layers, but also a good understanding of hypogene mineralisation characteristics. The rocks and the alteration styles present in the area, should be properly identified and characterised. For these purposes, a petrologic multi-scale (micro- to macro) approach is advised. Also, a good structural geology understanding is needed, since the structural control on mineralisation is supposed to be strong.

The structural architecture of the area should be depicted by using magnetic maps integrated with the results of existing and eventually, new geophysical survey data. It is expected that a magnetic survey can provide structural information with good detail; an UAV-borne magnetic survey over the full Project area is ongoing while completing this report.

Soil sampling should be continued with dense grid (at least 50x50 m) north and west of the already clearly identified anomaly zone in the central part of the Project. The exploration should start from the center and expand towards the outside of the anomalies. There is reasonable indication that this anomaly is the on-strike extension of the known mineralisation at the Kokumbo mine.

The comparison between the gold anomaly distribution, known mineralised veins, geophysical interpretation and reference geology, suggest to explore the contact zones at the edges of the greenstones, and around the biotite-muscovite granitoid. For the unexplored areas, a spaced grid up to 100x100 m, should be used for geochemical sampling; infill sampling should be designed upon results, to focus in areas of interest.

Recalling the comments on the geophysical interpretation, and considering the effective presence of a barren surficial cover of recent sediments, confirmed by assay, it is advised that a spaced reconnaissance sampling grid should be repeated, by reaching the in-situ regolith. Auger drilling is a relatively cheap and fast, reliable method for geochemical exploration in this environmental and geologic setting, and it is the method warmed for the next soil geochemical sampling phases. The hand-operated auger tool used so far, is hard to handle at depth greater than 1.0 m, and however, it is limited to a maximum depth of some 2 m, which in several case is not enough to reach the in-situ material. A concurrent way to sample and explore regolith, is the excavation of exploration trenches, which remains one of the best methods to test deeply altered soil profiles, as in the case of the Kimoukro project, and it is warmed to study the prominent gold geochemical anomalies outlined from surface soil sampling.

Once the project is fully permitted, equipment is needed in the ground, to ensure refurbishment of the access road, preparation of the site for the next phase, and a general leveling of transit terrain, as well as for preparing trenches and rig pads for the drilling campaign.

A series of shallow first pass holes are recommended to intersect the surface mineralisation along strike at a subsurface depth of between 25 and 50 meters along the known strike extent of the anomaly zone. Follow up drilling would be based on successful delineation of the zone, targeting deeper holes as warranted by drill results.

If trenching warrants the strong gold-in-soil geochemical anomalies found in the central zone of the project, a First Phase Diamond Drilling program (1,000 meters) is also recommended focusing on the known mineralisation in the central part of the project area.

About the technique of drilling, RC reconnaissance drilling is the most obvious technique to be used. However, the presence of ground water can inhibit the reliability of the RC samples due to crosscontamination due to wet material retained. Alternative techniques exist (i.e., RAB drilling, top hammer drilling); however, the quality of samples is generally poorer than RC, and share the same issue as RC in case of groundwater. Diamond drilling is the most effective but it is also the most expensive drilling method, and is normally used in more advanced stages of exploration. However, diamond drilling with oriented core is necessary (and will be necessary) to define the attitude and spacing of the mineralised structures.

Concerning assay method to be utilised, the recommendation is to use fire assay method for gold, however, a sufficient number of multielement assay will be needed to assess environmental conditions, and to investigate possible pathfinder for the mineralisation.

The exploration program implies the set-up of a camp and related logistics, sample storage facility, logging facility, shop, and so on. One hectare of land at the entrance of the village of Kimoukro can be

rented for the purpose; a pre-agreement is already discussed with the land owner and the chief of the village.

With the above in mind, a two-phased exploration program is designed.

26.1 Proposed exploration program

Phase 1 exploration: 0-6 months.

Phase 1 exploration program should focus in continued mapping and sampling of the northern and western area of geochemical anomalies identified during past soil geochemical surveys; auger drilling should be used for geochemical sampling. The project is subdivided in areas according to the exploration priority: 1: expansion of known gold anomaly encompassing the artisanal prospects; and 2: expansion along strike of the mineralisation and untested areas to the west.

The sampling grid will be done in two steps, first spaced and infill, accounting for the initial results. A total of 2000 m of auger drilling is planned for priority 1, producing some 600 samples to be assayed. Priority 2 will start with 1000 m auger drilling program using a wider grid; some 400 samples will be collected.

Trenches will be excavated to better understand the nature of geochemical anomaly and constrain the attitude of the mineralised veins that can be mapped. A total of 350 m of trenches is planned, and some 200 samples will be collected.

Figure 26.1 sketches the proposed priority areas for geochemical sampling, and the indicative location of the trenches.

A more detailed geological map of the Project shall be completed in the time frame, at appropriate scale (1:2000 or greater).

Phase 2 exploration: 6-12 months.

Complete reconnaissance geochemistry on additional areas (priority 3 to 6 in fig. 26-3

Initial drilling can commence at the end of Geochem sampling, to test the mineralisation at depth within the solid rock (the estimated thickness of regolite ranges from 3 to 10 m). The initial drilling should be a first-pass with spaced grid, and a second-pass to follow-up the initial results.

Drilling method to be used has to be chosen depending on presence of groundwater, and considering contractors availability.

The drill-hole program should be refined on the base of the results of initial trenching, and ongoing magnetic survey; with the current knowledge, the collar position and geometry of the proposed drill-holes is shown in figure 26.4.

A budget for the proposed initial exploration is provided, including all costs for the described items, according to recent quotation from reliable contractors.

YEAR 1 – PHASE 1	PLANNED QUANTITY	COST ESTIMATE
AUGER DRILLING	1000 m	CAD 40,000.00
TRENCHING	350 ml	CAD 20,000.00
SOIL ASSAY	1200 n.	CAD 60,000.00
FIRST PASS RC DRILLING	1000 m	CAD 180,000.00
ASSAY	800 n.	CAD 40,000.00
		TOTAL COST ESTIMATE
		CAD 340,000.00
YEAR 1 – PHASE 2	PLANNED QUANTITY	COST ESTIMATE
DIAMOND DRILLING	1000 m	CAD 250,000.00
ASSAY	800 n.	CAD 40,000.00
LOGGING, MODELLING		CAD 30,000.00
		TOTAL COST ESTIMATE
		CAD 320,000.00

With the above program, the total expenditure for year 1 is CAD 660,000.

To the phase 1 exploration, the cost for the ongoing UAV magnetic survey should be added, which is CAD 30,000.

In addition to this, admin, logistics, personnel and camp facilities costs are not included.

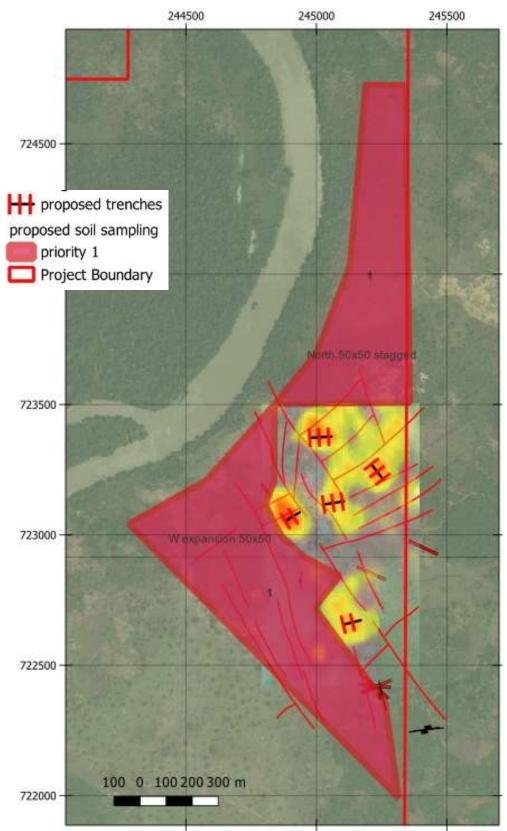


Figure 26–1 - Proposed areas and priority for geochemical exploration by auger drilling. In yellow to red, Geochem anomaly Au>20ppb.

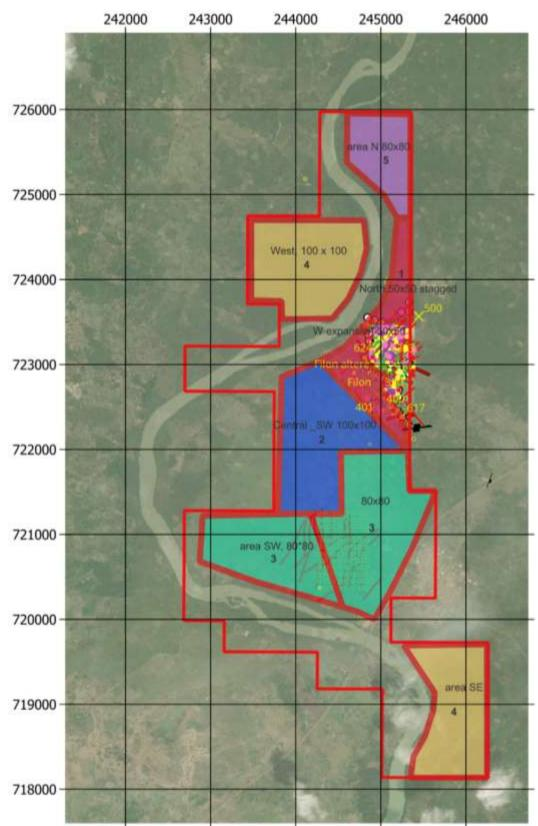


Figure 26–2 – Proposed Geochemical sampling program, by priority 1 to 5.

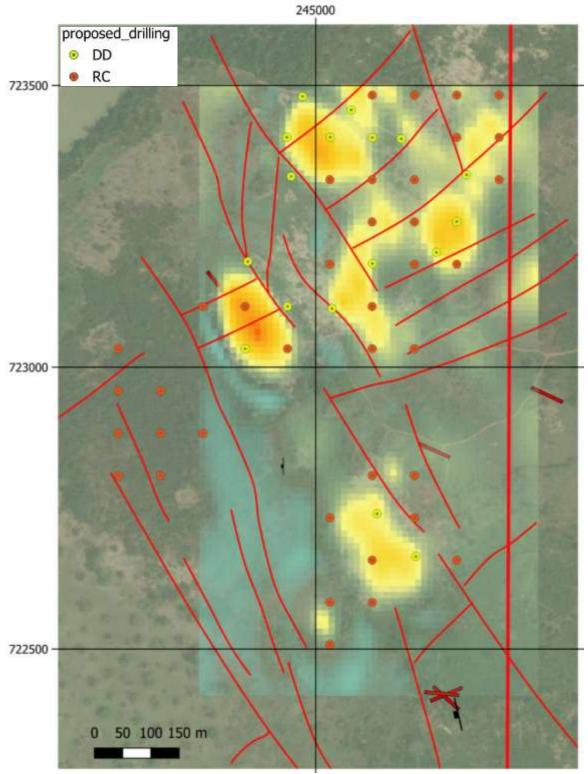


Figure 26–3 - Proposed drilling collar for phase 1 exploration; in the background, the discontinuities inferred from geophysics, and the Au anomaly in soil (yellow to red: >200ppb Au)

This page is intentionally left blank

27. References

Ahoussi K.E. et al. (2020). Surface Water Sediments Characterization Using Metallic Trace Elements (MTEs): Case of the Artisanal Gold Mining Sites of Kokumbo (Côte d'Ivoire). J. Env. Protection, v.11 n.9, 649-663.

Bessoles B. (1977). Géologie de l'Afrique. Vol 1: le Craton Ouest Africain. Bur.Rech. Géol. Min. Mem. 88. 402 p.

Billa M., Lescuyer J.L. (2005) - West African GIS Birimian Gold Potential. BRGM/RC-54093- FR, 44p., 11 ill.

Chauveau J.P. (1978). Contribution à la géographie historique de l'or en pays boule (Côte-d'Ivoire) Journal des Africanistes Année 1978, 48-1 pp. 15-69.

Costantini, P. (2019). Dipole-Dipole Resistivity and Induced Polarisation survey at the Kimoukro Prospect (Toumodi, Côte d'Ivoire). 3CGeo srl unpublished Report for DBD International.

Djroh, S., P., (2021). Dipole-Dipole Resistivity and Induced Polarisation Survey at the Kimoukro Prospect (Toumodi, Côte d'Ivoire). Bureau de Recherche Geophysique sarl unpublished Report for DBD International.

Degout D. (1951). Compte rendu de visite à Kokoumbo. vérification de l'existence d'indices de schéelite - s.l, Serv. Mines AOF, 1951, 3p.

Geosciences CD'I (2019) – Unpublished report for DBD International, IP/rho geophysical survey.

Goldfarb R. J., André-Mayer A.S., Jowitt S. M., Mudd G. M. (2017). West Africa: The World's Premier Paleoproterozoic Gold Province*. Economic Geology Vol. 112 (1), pp. 122-143.

Gouedji G.E.F., Ouattara Z., N'Cho C.E., Glougbe T.A.A.F., Coulibaly Y., Kouamelan A., Kamagate B. (2022). Pétrographie des métabasites aurifères du Kokumbo Bocca et de leurs produits d'altération (Centre de la Côte d'Ivoire). Rev. RAMRES vol. 10 n.2, p. 24-31.

Grenholm, M., Mark, J., Thébaud, N. (2019) - A geodynamic model for the Paleoproterozoic (ca. 2.27-1.96 Ga) Birimian Orogen of the southern West African Craton - Insights into an evolving accretionary-collisional orogenic system. Earth Science Reviews, Volume 192, p. 138-193.

Hayman P.C., Bolz P., Senyah P., Tegan E., S. Denyszyn d, Murphy D.T., Jessell M.W. (2023). Physical and geochemical reconstruction of a 2.35–2.1 Ga volcanic arc (Toumodi Greenstone Belt, Ivory Coast, West Africa). Precambrian Research, 389, 19 P.

Iandelli, N., (2021). Analisi geomatica con dati da telerilevamento di un'area della Costa d'Avorio (Kimoukro). Geofield srl unpublished Report for DBD International.

Knopf, D. (1969) - Inventaire des indices de diamant de Côte d'Ivoire. Fichier. Bibliographie. Carte. Abidjan, SODEMI, rap. n° 246, 1969, 27 p.

Masurel Q., Eglinger A., Thébaud N. et al. (2022a). Paleoproterozoic gold events in the southern West African Craton: review and synopsis. Miner Deposita 57, 513–537.

Masurel Q., Thébaud, N., Allibone, A. et al. (2022b). Intrusion-related affinity and orogenic gold overprint at the Paleoproterozoic Bonikro Au–(Mo) deposit (Côte d'Ivoire, West African Craton). Mineralium Deposita 57, 557–580.

Mobio A., (2019). Rapport sur un levé de Polarisation Provoquée/Résistivité effectué a Kimoukro Cote D'ivoire, Afrique de L'Ouest. Geosciences, unpublished Report for DBD International.

Mortimer J. (1990). Evolution of the Early Proterozoic Toumodi volcanic group and ssociated rocks, Ivory Coast. PhD Thesis, University of Portsmouth, UK. 375 pp.

Mortimer, J. (2016). Paleoproterozoic geology of the Toumodi area, Ivory Coast, 1:100,000. Journal of Maps, 12, S1, 392-400.

N'Guessan N.H., Allialy M.E., Koaudio F.JL.H., Gnanzou A. (2017). Structural Control of Auriferous Mineralization in the Birimian: Case of the Agbahou Deposit in the Region of Divo, Côte d'Ivoire. International Journal of Geosciences, 8, 189-204.

Ouattara Z., Coulibaly Y., Boiron M.C. (2021). Shear-hosted gold mineralization in the Oumé-Fettèkro greenstone belt, Côte d'Ivoire: the Bonikro deposit. Geological Society, London, Special Publications, 502 (1): 147-158.

Nencetti A. (2022). Pole-Dipole IP/Resistivity Survey at the Kimoukro NE project area (Toumodi, Côte d'Ivoire) Data Processing & Interpretation. Trigeo snc, unpublished Report for DBD International.

Prospectors and Developers Association of Canada (2017). Exploration Assessment Data Digital Formats Proposal, Version 1.0: Unpublished document available from the PDAC website at http://www.pdac.ca/docs/default-source/priorities/geosciences/pdac-2017_exploration-assessmentdata-digital-formats-proposal-final-web.pdf?sfvrsn=a048bc98_0.

Sonnendrucker P. (1967). Etude de synthèse sur l'or en Côte d'Ivoire. La région aurifère du Baoulé Sud - Abidjan, SODEMI, rap. n° 208, 1967, 89 p.

Sun Xianfang & Rosin, Paul & Martin, Ralph & Langbein, Frank. (2007). Fast and effective featurepreserving mesh denoising. IEEE Trans Vis Comput Graph. IEEE Trans. Vis. Comput. Graph., 13, 925-938.

Sylvain A.K. et al. (2020). Diagnostics of Environmental Risks and Mapping of Surface Water Sensitivity Due to Metal Contamination from Artisanal Gold Mining in Côte d'Ivoire: Case of Angovia, Kokumbo, Hiré and Agbaou. Journal of Geoscience and Environment Protection, 2020, 8, 47-64. Università degli Studi di Siena (2023), prof. C. Viti. Report analitico campioni: 393A, 393B, 500, 501. Unpublished internal report for SPAM srl, 14/01/2023.

Vidal M., Gumiaux, C., Cagnard F., Pouclet A., Ouattara G., Pichon M. (2009). Evolution of a Paleoproterozoic "weak type" orogeny in the West African Craton (Ivory Coast). Tectonophysics 477, 145–159

28. Appendix 1 – soil sample results

Sample	х	Y	Туре	Au ppb	Assay_Method	Certificate
8m du PK-29	244982	722755	Soil	56.6	AQ252	ABJ21001308A
Gravier rouge	245266	722845	Soil	65.8	AQ252	ABJ21001308A
PK-01	244544	722901	Soil Pulp	178.4	AQ252	ABJ21001308A
PK-02	244540	722756	Soil Pulp	9.1	AQ252	ABJ21001308A
РК-03	244540	722602	Soil Pulp	7.4	AQ252	ABJ21001308A
РК-04	244540	722452	Soil Pulp	3	AQ252	ABJ21001308A
PK-05	244539	722301	Soil Pulp	5.3	AQ252	ABJ21001308A
РК-06	244535	722153	Soil Pulp	1.6	AQ252	ABJ21001308A
РК-07	244538	722004	Soil Pulp	1.6	AQ252	ABJ21001308A
РК-08	244540	721854	Soil Pulp	1.3	AQ252	ABJ21001308A
РК-09	244538	721704	Soil Pulp	6	AQ252	ABJ21001308A
РК-10	244684	722901	Soil Pulp	50.3	AQ252	ABJ21001308A
PK-11	244690	722752	Soil Pulp	44.7	AQ252	ABJ21001308A
РК-12	244690	722604	Soil Pulp	10.6	AQ252	ABJ21001308A
РК-13	244688	722453	Soil Pulp	5.6	AQ252	ABJ21001308A
РК-14	244691	722303	Soil Pulp	6.1	AQ252	ABJ21001308A
PK-15	244690	722153	Soil Pulp	1.7	AQ252	ABJ21001308A
РК-16	244689	722002	Soil Pulp	1.8	AQ252	ABJ21001308A
PK-17	244692	721852	Soil Pulp	14	AQ252	ABJ21001308A
PK-18	244689	721702	Soil Pulp	2.1	AQ252	ABJ21001308A
РК-19	244834	722904	Soil Pulp	12.5	AQ252	ABJ21001308A
РК-20	244839	722759	Soil Pulp	12.5	AQ252	ABJ21001308A
PK-21	244839	722602	Soil Pulp	303	AQ252	ABJ21001308A
РК-22	244838	722452	Soil Pulp	4.3	AQ252	ABJ21001308A
РК-23	244839	722303	Soil Pulp	2.6	AQ252	ABJ21001308A
РК-24	244839	722153	Soil Pulp	2.6	AQ252	ABJ21001308A
РК-25	244841	722004	Soil Pulp	3.1	AQ252	ABJ21001308A
РК-26	244838	721863	Soil Pulp	2.4	AQ252	ABJ21001308A
РК-27	244837	721704	•	3.2	AQ252	ABJ21001308A
РК-29	244989	722753	Soil Pulp	13.6	AQ252	ABJ21001308A
РК-30	244985	722597	Soil Pulp	6752.4	AQ252	ABJ21001308A
PK-31	244992	722450	Soil Pulp	279	AQ252	ABJ21001308A
РК-32	244990	722303	Soil Pulp	15.1	AQ252	ABJ21001308A
РК-33	244985	722158	Soil Pulp	5.5	AQ252	ABJ21001308A
РК-34	244989	722003	Soil Pulp	5.9	AQ252	ABJ21001308A
PK-35	244991	721853	Soil Pulp	3.4	AQ252	ABJ21001308A
РК-36	244993	721699	Soil Pulp	19.9	AQ252	ABJ21001308A
PK-37	245145	722904	Soil Pulp	9.5	AQ252	ABJ21001308A
PK-38	245139	722754	Soil Pulp	62.9	AQ252	ABJ21001308A
РК-39	245138	722601	Soil Pulp	154.6	AQ252	ABJ21001308A

РК-40	245139	722453	Soil	151.6	AQ252	ABJ21001308A
PK-41	245140	722152	Soil	40.3	AQ252	ABJ21001308A
PK-42	245136	722152	Soil	11.2	AQ252	ABJ21001308A
РК-43	245135	722004	Soil	7.7	AQ252	ABJ21001308A
РК-44	245136	721855	Soil	6.3	AQ252	ABJ21001308A
PK-45	245139	721704	Soil	13.5	AQ252	ABJ21001308A
РК-46	245291	722900	Soil	28.9	AQ252	ABJ21001308A
PK-47	245288	722750	Soil	47.7	AQ252	ABJ21001308A
PK-48	245290	722601	Soil	10.6	AQ252	ABJ21001308A
PK-49	245288	722454	Soil	27.1	AQ252	ABJ21001308A
PK-50	245290	722305	Soil	29.3	AQ252	ABJ21001308A
PK-51	245286	722154	Soil	7.7	AQ252	ABJ21001308A
PK-52	245290	722005	Soil	11.2	AQ252	ABJ21001308A
PK-53	245294	721857	Soil	42.3	AQ252	ABJ21001308A
PK-54	245290	721708	Soil	5.4	AQ252	ABJ21001308A
KO_1	244809	723206	Soil	15	FE450	ABJ21002071
KO_10	244807	722936	Soil	11	FE450	ABJ21002071
KO_100	244900	722665	Soil	11	FE450	ABJ21002071
KO_101	244898	722637	Soil	9	FE450	ABJ21002071
KO_102	244893	722606	Soil	13	FE450	ABJ21002071
KO_103	244900	722571	Soil	15	FE450	ABJ21002071
KO_104	244900	722546	Soil	27	FE450	ABJ21002071
KO_105	244901	722519	Soil	15	FE450	ABJ21002071
KO_106	244897	722486	Soil	12	FE450	ABJ21002071
KO_107	244899	722454	Soil	4	FE450	ABJ21002071
KO_108	244898	722426	Soil	11	FE450	ABJ21002071
KO_109	244928	723210	Soil	174	FE450	ABJ21002071
KO_11	244808	722909	Soil	8	FE450	ABJ21002071
KO_110	244930	723177	Soil	85	FE450	ABJ21002071
KO_111	244930	723145	Soil	69	FE450	ABJ21002071
KO_112	244928	723116	Soil	108	FE450	ABJ21002071
KO_113	244931	723087	Soil	223	FE450	ABJ21002071
KO_114	244929	723059	Soil	754	FE450	ABJ21002071
KO_115	244926	723029	Soil	293	FE450	ABJ21002071
KO_117	244927	722964	Soil	61	FE450	ABJ21002071
KO_118	244928	722936	Soil	24	FE450	ABJ21002071
KO_119	244931	722909	Soil	12	FE450	ABJ21002071
KO_12	244806	722875	Soil	10	FE450	ABJ21002071
KO_120	244932	722877	Soil	41	FE450	ABJ21002071
KO_121	244928	722846	Soil	32	FE450	ABJ21002071
KO_122	244927	722813	Soil	9	FE450	ABJ21002071
KO_123	244928	722786	Soil	21	FE450	ABJ21002071
KO_124	244929	722756	Soil	30	FE450	ABJ21002071
KO_125	244929	722725	Soil	6	FE450	ABJ21002071

KO_126	244931	722693	Soil	4	FE450	ABJ21002071
KO_127	244930	722667	Soil	5	FE450	ABJ21002071
KO_128	244927	722638	Soil	12	FE450	ABJ21002071
KO_129	244921	722612	Soil	31	FE450	ABJ21002071
KO_13	244807	722847	Soil	24	FE450	ABJ21002071
KO_130	244931	722582	Soil	131	FE450	ABJ21002071
KO_131	244925	722550	Soil	24	FE450	ABJ21002071
KO_132	244928	722512	Soil	43	FE450	ABJ21002071
KO_133	244929	722485	Soil	243	FE450	ABJ21002071
KO_134	244929	722454	Soil	7	FE450	ABJ21002071
KO_135	244926	722424	Soil	44	FE450	ABJ21002071
KO_136	244958	723205	Soil	55	FE450	ABJ21002071
KO_137	244958	723177	Soil	50	FE450	ABJ21002071
KO_138	244959	723145	Soil	193	FE450	ABJ21002071
KO_139	244958	723117	Soil	71	FE450	ABJ21002071
KO_14	244808	722816	Soil	12	FE450	ABJ21002071
KO_140	244956	723086	Soil	48	FE450	ABJ21002071
KO_141	244955	723055	Soil	324	FE450	ABJ21002071
KO_142	244957	723024	Soil	251	FE450	ABJ21002071
KO_143	244957	722994	Soil	122	FE450	ABJ21002071
KO_144	244957	722966	Soil	43	FE450	ABJ21002071
KO_145	244956	722933	Soil	43	FE450	ABJ21002071
KO_146	244956	722906	Soil	136	FE450	ABJ21002071
KO_147	244960	722875	Soil	86	FE450	ABJ21002071
KO_148	244958	722848	Soil	19	FE450	ABJ21002071
KO_149	244956	722817	Soil	171	FE450	ABJ21002071
KO_15	244808	722788	Soil	22	FE450	ABJ21002071
KO_150	244959	722788	Soil	27	FE450	ABJ21002071
KO_151	244956	722757	Soil	11	FE450	ABJ21002071
KO_152	244958	722727	Soil	9	FE450	ABJ21002071
KO_153	244959	722696	Soil	10	FE450	ABJ21002071
KO_154	244959	722667	Soil	19	FE450	ABJ21002071
KO_155	244962	722636	Soil	14	FE450	ABJ21002071
KO_156	244961	722606	Soil	18	FE450	ABJ21002071
KO_157	244961	722580	Soil	16	FE450	ABJ21002071
KO_158	244958	722548	Soil	15	FE450	ABJ21002071
KO_159	244958	722510	Soil	43	FE450	ABJ21002071
KO_16	244806	722753	Soil	103	FE450	ABJ21002071
KO_160	244956	722487	Soil	24	FE450	ABJ21002071
KO_161	244963	722453	Soil	16	FE450	ABJ21002071
KO_162	244958	722426	Soil	8	FE450	ABJ21002071
KO_163	244986	723207	Soil	32	FE450	ABJ21002071
KO_164	244990	723177	Soil	121	FE450	ABJ21002071
KO_165	244989	723147	Soil	61	FE450	ABJ21002071

KO_166	244991	723116	Soil	38	FE450	ABJ21002071
KO_167	244990	723085	Soil	137	FE450	ABJ21002071
KO_168	244990	723060	Soil	41	FE450	ABJ21002071
KO_169	244991	723024	Soil	30	FE450	ABJ21002071
KO_17	244808	722726	Soil	19	FE450	ABJ21002071
KO_170	244990	722998	Soil	86	FE450	ABJ21002071
KO_171	244988	722967	Soil	40	FE450	ABJ21002071
KO_175	244989	722844	Soil	250	FE450	ABJ21002071
KO_176	244990	722818	Soil	21	FE450	ABJ21002071
KO_177	244990	722787	Soil	30	FE450	ABJ21002071
KO_178	244989	722757	Soil	21	FE450	ABJ21002071
KO_179	244990	722727	Soil	11	FE450	ABJ21002071
KO_18	244810	722695	Soil	9	FE450	ABJ21002071
KO_180	244988	722695	Soil	16	FE450	ABJ21002071
KO_181	244990	722670	Soil	26	FE450	ABJ21002071
KO_182	244987	722637	Soil	17	FE450	ABJ21002071
KO_183	244986	722613	Soil	13	FE450	ABJ21002071
KO_184	244992	722578	Soil	9	FE450	ABJ21002071
KO_185	244987	722544	Soil	16	FE450	ABJ21002071
KO_186	244987	722520	Soil	54	FE450	ABJ21002071
KO_187	244986	722487	Soil	42	FE450	ABJ21002071
KO_188	244988	722460	Soil	16	FE450	ABJ21002071
KO_189	244989	722425	Soil	17	FE450	ABJ21002071
КО_19	244805	722666	Soil	5	FE450	ABJ21002071
KO_190	245019	723203	Soil	32	FE450	ABJ21002071
KO_191	245024	723176	Soil	67	FE450	ABJ21002071
KO_192	245018	723145	Soil	39	FE450	ABJ21002071
KO_193	245019	723115	Soil	41	FE450	ABJ21002071
KO_194	245017	723083	Soil	28	FE450	ABJ21002071
KO_195	245014	723055	Soil	19	FE450	ABJ21002071
KO_196	245022	723024	Soil	24	FE450	ABJ21002071
KO_197	245020	723000	Soil	23	FE450	ABJ21002071
KO_198	245018	722966	Soil	13	FE450	ABJ21002071
KO_199	245018	722936	Soil	35	FE450	ABJ21002071
КО_2	244808	723179	Soil	27	FE450	ABJ21002071
KO_20	244808	722635	Soil	5	FE450	ABJ21002071
KO_21	244809	722609	Soil	missing		
KO_22	244801	722571	Soil	12	FE450	ABJ21002071
КО_23	244799	722545	Soil	5	FE450	ABJ21002071
КО_24	244799	722520	Soil	20	FE450	ABJ21002071
ко_25	244802	722491	Soil	6	FE450	ABJ21002071
KO_26	244806	722456	Soil	2	FE450	ABJ21002071
КО_27	244806	722429	Soil	2	FE450	ABJ21002071
КО_28	244838	723204	Soil	37	FE450	ABJ21002071

KO_29	244839	723178	Soil	185	FE450	ABJ21002071
KO_3	244808	723146	Soil	24	FE450	ABJ21002071
KO_30	244834	723144	Soil	113	FE450	ABJ21002071
KO_31	244841	723113	Soil	90	FE450	ABJ21002071
KO_32	244840	723085	Soil	198	FE450	ABJ21002071
KO_33	244836	723055	Soil	50	FE450	ABJ21002071
KO_34	244840	723027	Soil	32	FE450	ABJ21002071
KO_35	244838	722997	Soil	61	FE450	ABJ21002071
KO_36	244842	722965	Soil	24	FE450	ABJ21002071
KO_37	244840	722934	Soil	16	FE450	ABJ21002071
KO_38	244839	722906	Soil	11	FE450	ABJ21002071
КО_39	244836	722875	Soil	11	FE450	ABJ21002071
КО_4	244809	723144	Soil	30	FE450	ABJ21002071
KO_40	244839	722847	Soil	5	FE450	ABJ21002071
KO_41	244840	722815	Soil	6	FE450	ABJ21002071
KO_42	244837	722787	Soil	6	FE450	ABJ21002071
KO_43	244839	722756	Soil	6	FE450	ABJ21002071
KO_44	244839	722728	Soil	7	FE450	ABJ21002071
KO_45	244837	722697	Soil	8	FE450	ABJ21002071
KO_46	244838	722664	Soil	17	FE450	ABJ21002071
KO_47	244839	722635	Soil	6	FE450	ABJ21002071
KO_48	244841	722607	Soil	5	FE450	ABJ21002071
KO_49	244841	722577	Soil	24	FE450	ABJ21002071
KO_5	244808	723083	Soil	18	FE450	ABJ21002071
KO_50	244839	722547	Soil	12	FE450	ABJ21002071
KO_55	244869	723209	Soil	19	FE450	ABJ21002071
KO_56	244872	723176	Soil	173	FE450	ABJ21002071
KO_57	244868	723148	Soil	33	FE450	ABJ21002071
KO_58	244860	723116	Soil	2001	FE450	ABJ21002071
KO_59	244871	723085	Soil	698	FE450	ABJ21002071
КО_6	244810	723057	Soil	31	FE450	ABJ21002071
KO_60	244871	722058	Soil	63	FE450	ABJ21002071
KO_61	244869	722025	Soil	22	FE450	ABJ21002071
KO_62	244867	722995	Soil	47	FE450	ABJ21002071
KO_63	244866	722967	Soil	19	FE450	ABJ21002071
KO_64	244867	722938	Soil	12	FE450	ABJ21002071
KO_65	244865	722903	Soil	65	FE450	ABJ21002071
KO_66	244870	722880	Soil	13	FE450	ABJ21002071
_ КО_67	244867	722845	Soil	10	FE450	ABJ21002071
_ КО_68	244868	722817	Soil	16	FE450	ABJ21002071
 КО_69	244868	722785	Soil	8	FE450	ABJ21002071
_ КО_7	244809	723026	Soil	7	FE450	ABJ21002071
_ КО_70	244871	722759	Soil	4	FE450	ABJ21002071
_ KO_71	244868	722723	Soil	11	FE450	ABJ21002071
_						

KO_72	244866	722698	Soil	6	FE450	ABJ21002071
KO_73	244866	722668	Soil	7	FE450	ABJ21002071
KO_74	244865	722637	Soil	22	FE450	ABJ21002071
KO_75	244864	722605	Soil	23	FE450	ABJ21002071
KO_76	244867	722580	Soil	14	FE450	ABJ21002071
KO_77	244868	722548	Soil	41	FE450	ABJ21002071
KO_78	244870	722515	Soil	13	FE450	ABJ21002071
KO_79	244866	722488	Soil	9	FE450	ABJ21002071
КО_8	244810	722995	Soil	15	FE450	ABJ21002071
KO_80	244866	722456	Soil	73	FE450	ABJ21002071
KO_83	244896	723170	Soil	59	FE450	ABJ21002071
КО_84	244898	723147	Soil	401	FE450	ABJ21002071
KO_85	244896	723114	Soil	397	FE450	ABJ21002071
KO_87	244898	723058	Soil	2532	FE450	ABJ21002071
KO_88	244898	723027	Soil	97	FE450	ABJ21002071
ко_89	244898	722997	Soil	182	FE450	ABJ21002071
КО_9	244809	722965	Soil	19	FE450	ABJ21002071
ко_90	244895	722964	Soil	40	FE450	ABJ21002071
KO_91	244895	722935	Soil	10	FE450	ABJ21002071
KO_92	244894	722907	Soil	48	FE450	ABJ21002071
КО_93	244894	722878	Soil	16	FE450	ABJ21002071
КО_94	244897	722844	Soil	10	FE450	ABJ21002071
KO_95	244900	722818	Soil	30	FE450	ABJ21002071
КО_96	244897	722785	Soil	7	FE450	ABJ21002071
KO_97	244898	722755	Soil	17	FE450	ABJ21002071
KO_98	244899	722726	Soil	7	FE450	ABJ21002071
KO_99	244896	722696	Soil	29	FE450	ABJ21002071
25 HA 404	245333	723225	Soil	22	FE450	ABJ21002072
25 HA 405	245336	723174	Soil	84	FE450	ABJ21002072
25 HA 406	245338	723122	Soil	266	FE450	ABJ21002072
25 HA 407	245333	723071	Soil	35	FE450	ABJ21002072
25 HA 408	245336	723023	Soil	23	FE450	ABJ21002072
25 HA 409	245340	722973	Soil	46	FE450	ABJ21002072
25 HA 410	245336	722824	Soil	27	FE450	ABJ21002072
25 HA 411	245336	722876	Soil	74	FE450	ABJ21002072
25 HA 415	245378	723221	Soil	48	FE450	ABJ21002072
25 HA 416	245389	723170	Soil	381	FE450	ABJ21002072
25 HA 417	245385	722123	Soil	2	FE450	ABJ21002072
25 HA 418	245383	723077	Soil	125	FE450	ABJ21002072
25 HA 419	245383	723025	Soil	18	FE450	ABJ21002072
25 HA 420	245381	722972	Soil	76	FE450	ABJ21002072
25 HA 421	245379	722923	Soil	161	FE450	ABJ21002072
25 HA 422	245382	722871	Soil	167	FE450	ABJ21002072
25 HA 456	245241	723063	Soil	146	FE450	ABJ21002072

25 HA 457	245242	723011	Soil	34	FE450	ABJ21002072
25 HA 458	245248	723158	Soil	105	FE450	ABJ21002072
25 HA 459	245237	723115	Soil	127	FE450	ABJ21002072
25 HA 460	245241	723214	Soil	128	FE450	ABJ21002072
25 HA 461	245237	722914	Soil	62	FE450	ABJ21002072
25 HA 462	245287	723008	Soil	208	FE450	ABJ21002072
25 HA 463	245287	722957	Soil	14	FE450	ABJ21002072
25 HA 464	245286	723108	Soil	44	FE450	ABJ21002072
25 HA 465	245287	723661	Soil	115	FE450	ABJ21002072
25 HA 466	245293	723209	Soil	65	FE450	ABJ21002072
25 HA 467	245287	723165	Soil	62	FE450	ABJ21002072
25 HA 468	245233	722963	Soil	16	FE450	ABJ21002072
25 HA 469	245291	722916	Soil	25	FE450	ABJ21002072
KO_204	245022	722787	Soil	113	FE450	ABJ21002072
KO_205	245019	722754	Soil	34	FE450	ABJ21002072
KO_206	245014	722722	Soil	23	FE450	ABJ21002072
KO_207	245022	722695	Soil	154	FE450	ABJ21002072
KO_208	245017	722666	Soil	26	FE450	ABJ21002072
KO_209	245020	722632	Soil	15	FE450	ABJ21002072
KO_210	245017	722609	Soil	11	FE450	ABJ21002072
KO_211	245018	722574	Soil	101	FE450	ABJ21002072
KO_212	245013	722548	Soil	898	FE450	ABJ21002072
KO_213	245015	722517	Soil	13	FE450	ABJ21002072
KO_214	245020	722486	Soil	8	FE450	ABJ21002072
KO_215	245020	722457	Soil	68	FE450	ABJ21002072
KO_216	245019	722426	Soil	14	FE450	ABJ21002072
KO_217	245047	723207	Soil	71	FE450	ABJ21002072
KO_218	245050	723175	Soil	240	FE450	ABJ21002072
KO_219	245049	723145	Soil	63	FE450	ABJ21002072
KO_220	245047	723119	Soil	1322	FE450	ABJ21002072
KO_221	245048	723083	Soil	34	FE450	ABJ21002072
KO_222	245048	723057	Soil	22	FE450	ABJ21002072
KO_223	245046	723024	Soil	25	FE450	ABJ21002072
KO_224	245047	722995	Soil	22	FE450	ABJ21002072
KO_225	245050	722968	Soil	24	FE450	ABJ21002072
KO_226	245046	722928	Soil	missing		
KO_227	245051	722913	Soil	153	FE450	ABJ21002072
KO_232	245045	722759	Soil	124	FE450	ABJ21002072
KO_233	245048	722728	Soil	467	FE450	ABJ21002072
KO_234	245050	722696	Soil	231	FE450	ABJ21002072
KO_235	245046	722666	Soil	41	FE450	ABJ21002072
KO_236	245049	722635	Soil	196	FE450	ABJ21002072
KO_237	245049	722606	Soil	85	FE450	ABJ21002072
KO_238	245047	722577	Soil	44	FE450	ABJ21002072

KO_239	245041	722546	Soil	21	FE450	ABJ21002072
KO_240	245042	722520	Soil	7	FE450	ABJ21002072
KO_241	245045	722486	Soil	7	FE450	ABJ21002072
KO_242	245048	722454	Soil	4	FE450	ABJ21002072
KO_243	245049	722423	Soil	5	FE450	ABJ21002072
KO_244	245079	723206	Soil	662	FE450	ABJ21002072
KO_245	245077	723157	Soil	423	FE450	ABJ21002072
KO_246	245078	723147	Soil	912	FE450	ABJ21002072
KO_247	245077	723115	Soil	259	FE450	ABJ21002072
KO_248	245077	723084	Soil	6	FE450	ABJ21002072
KO_249	245080	723057	Soil	119	FE450	ABJ21002072
KO_250	245082	723025	Soil	246	FE450	ABJ21002072
KO_251	245078	723998	Soil	39	FE450	ABJ21002072
KO_252	245067	723970	Soil	15	FE450	ABJ21002072
KO_253	245077	722934	Soil	32	FE450	ABJ21002072
KO_254	245078	722911	Soil	21	FE450	ABJ21002072
KO_255	245078	722874	Soil	18	FE450	ABJ21002072
KO_256	245080	722850	Soil	48	FE450	ABJ21002072
KO_257	245078	722819	Soil	46	FE450	ABJ21002072
KO_258	245079	722785	Soil	91	FE450	ABJ21002072
KO_259	245075	722755	Soil	236	FE450	ABJ21002072
KO_260	245076	722724	Soil	629	FE450	ABJ21002072
KO_261	245078	722692	Soil	69	FE450	ABJ21002072
KO_262	245079	722665	Soil	97	FE450	ABJ21002072
KO_263	245080	722632	Soil	216	FE450	ABJ21002072
KO_264	245072	722609	Soil	36	FE450	ABJ21002072
KO_265	245077	722572	Soil	41	FE450	ABJ21002072
KO_266	245079	722550	Soil	17	FE450	ABJ21002072
KO_268#1	245078	722484	Soil	30	FE450	ABJ21002072
KO_269	245076	722453	Soil	5	FE450	ABJ21002072
KO_270	245077	722423	Soil	6	FE450	ABJ21002072
KO_271	245108	723204	Soil	185	FE450	ABJ21002072
KO_272	245111	723175	Soil	54	FE450	ABJ21002072
KO_273	245106	723146	Soil	33	FE450	ABJ21002072
KO_274	245106	723117	Soil	111	FE450	ABJ21002072
KO_275	245110	723087	Soil	628	FE450	ABJ21002072
KO_276	245109	723054	Soil	502	FE450	ABJ21002072
КО_277	245106	723025	Soil	183	FE450	ABJ21002072
KO_278	245105	723000	Soil	73	FE450	ABJ21002072
KO_279	245113	723964	Soil	17	FE450	ABJ21002072
KO_280	245108	722935	Soil	83	FE450	ABJ21002072
KO_281	245111	722909	Soil	19	FE450	ABJ21002072
KO_282	245111	722878	Soil	20	FE450	ABJ21002072
KO_283	245107	722838	Soil	30	FE450	ABJ21002072

KO_285	245109	722786	Soil	26	FE450	ABJ21002072
KO_286	245109	722759	Soil	701	FE450	ABJ21002072
KO_287	245106	722726	Soil	200	FE450	ABJ21002072
KO_288	245109	722698	Soil	402	FE450	ABJ21002072
KO_289	245111	722666	Soil	590	FE450	ABJ21002072
KO_290	245111	722640	Soil	643	FE450	ABJ21002072
KO_291	245106	722607	Soil	297	FE450	ABJ21002072
KO_292	245107	722576	Soil	103	FE450	ABJ21002072
KO_293	245107	722546	Soil	53	FE450	ABJ21002072
KO_295	245116	722489	Soil	62	FE450	ABJ21002072
KO_296	245107	722455	Soil	25	FE450	ABJ21002072
KO_297	245107	722429	Soil	16	FE450	ABJ21002072
KO_298	245139	723208	Soil	288	FE450	ABJ21002072
ко_299	245137	723154	Soil	32	FE450	ABJ21002072
ко_300	245135	723141	Soil	18	FE450	ABJ21002072
KO_301	245135	723114	Soil	40	FE450	ABJ21002072
КО_302	245137	723086	Soil	255	FE450	ABJ21002072
KO_303	245138	723058	Soil	33	FE450	ABJ21002072
КО_304	245138	723026	Soil	209	FE450	ABJ21002072
KO_305	245137	723998	Soil	45	FE450	ABJ21002072
KO_306	245136	722966	Soil	19	FE450	ABJ21002072
KO_307	245136	722934	Soil	15	FE450	ABJ21002072
KO_308	245135	722907	Soil	42	FE450	ABJ21002072
KO_309	245137	722876	Soil	48	FE450	ABJ21002072
KO_310	245138	722843	Soil	102	FE450	ABJ21002072
KO_311	245137	722815	Soil	552	FE450	ABJ21002072
KO_312	245135	722785	Soil	70	FE450	ABJ21002072
KO_313	245140	722753	Soil	35	FE450	ABJ21002072
KO_314	245137	722698	Soil	67	FE450	ABJ21002072
KO_315	245139	722666	Soil	702	FE450	ABJ21002072
KO_316	245138	722635	Soil	186	FE450	ABJ21002072
KO_317	245135	722604	Soil	217	FE450	ABJ21002072
KO_318	245136	722603	Soil	122	FE450	ABJ21002072
KO_319	245139	722576	Soil	81	FE450	ABJ21002072
KO_320	245135	722545	Soil	29	FE450	ABJ21002072
KO_322	245137	722481	Soil	12	FE450	ABJ21002072
KO_323	245141	722453	Soil	14	FE450	ABJ21002072
 КО_324	245140	722425	Soil	56	FE450	ABJ21002072
_ КО_325	245169	723207	Soil	missing		
_ КО_326	245168	723178	Soil	61	FE450	ABJ21002072
 КО_327	245171	723147	Soil	226	FE450	ABJ21002072
 КО328	245169	723118	Soil	86	FE450	ABJ21002072
 КО330	245169	723056	Soil	312	FE450	ABJ21002072
_ КО_331	245168	723025	Soil	107	FE450	ABJ21002072
—						

КО_332	245170	722998	Soil	52	FE450	ABJ21002072
KO_333	245169	722969	Soil	20	FE450	ABJ21002072
KO_334	245168	722939	Soil	131	FE450	ABJ21002072
KO_335	245169	722908	Soil	21	FE450	ABJ21002072
KO_336	245166	722876	Soil	101	FE450	ABJ21002072
KO_337	245164	722847	Soil	146	FE450	ABJ21002072
KO_338	245166	722816	Soil	27	FE450	ABJ21002072
KO_339	245167	722785	Soil	68	FE450	ABJ21002072
KO_341	245167	722726	Soil	23	FE450	ABJ21002072
KO_342	245165	722695	Soil	148	FE450	ABJ21002072
KO_343	245170	722666	Soil	570	FE450	ABJ21002072
KO_344	245166	722636	Soil	566	FE450	ABJ21002072
KO_345	245167	722608	Soil	214	FE450	ABJ21002072
KO_346	245171	722578	Soil	33	FE450	ABJ21002072
KO_347	245165	722545	Soil	30	FE450	ABJ21002072
KO_348	245172	722514	Soil	194	FE450	ABJ21002072
KO_350	245170	722456	Soil	14	FE450	ABJ21002072
KO_351	245170	722427	Soil	8	FE450	ABJ21002072
KO_352	245200	723207	Soil	124	FE450	ABJ21002072
KO_353	245197	723178	Soil	57	FE450	ABJ21002072
KO_354	245198	723149	Soil	26	FE450	ABJ21002072
KO_355	245199	723116	Soil	30	FE450	ABJ21002072
KO_356	245197	723087	Soil	111	FE450	ABJ21002072
KO_357	245201	723055	Soil	45	FE450	ABJ21002072
KO_358	245199	722027	Soil	18	FE450	ABJ21002072
KO_359	245198	722999	Soil	34	FE450	ABJ21002072
KO_360	245201	722965	Soil	41	FE450	ABJ21002072
KO_361	245195	722935	Soil	missing		
KO_362	245198	722907	Soil	94	FE450	ABJ21002072
KO_363	245198	722873	Soil	18	FE450	ABJ21002072
KO_364	245201	722847	Soil	276	FE450	ABJ21002072
KO_365	245198	722818	Soil	74	FE450	ABJ21002072
KO_366	245200	722786	Soil	106	FE450	ABJ21002072
KO_367	245202	722765	Soil	34	FE450	ABJ21002072
KO_368	245196	722728	Soil	49	FE450	ABJ21002072
KO_369	245198	722696	Soil	238	FE450	ABJ21002072
KO_370	245199	722666	Soil	86	FE450	ABJ21002072
KO_371	245196	722638	Soil	58	FE450	ABJ21002072
KO_372	245198	722607	Soil	113	FE450	ABJ21002072
KO_373	245198	722578	Soil	6	FE450	ABJ21002072
KO_374	245197	722547	Soil	10	FE450	ABJ21002072
KO_375	245202	722518	Soil	42	FE450	ABJ21002072
KO_377	245195	722459	Soil	88	FE450	ABJ21002072
KO_378	245195	722423	Soil	86	FE450	ABJ21002072

K0466_01	244281	721251	Soil	2	FE450	ABJ21003463
K0466_02	244277	721163	Soil	2	FE450	ABJ21003463
K0466_03	244277	721089	Soil	2	FE450	ABJ21003463
K0466_04	244283	721010	Soil	2	FE450	ABJ21003463
K0466_05	244277	720331	Soil	2	FE450	ABJ21003463
K0466_06	244278	720855	Soil	2	FE450	ABJ21003463
K0466_07	244279	720770	Soil	2	FE450	ABJ21003463
K0466_08	244277	720688	Soil	2	FE450	ABJ21003463
K0466_09	244278	720609	Soil	3	FE450	ABJ21003463
K0466_10	244274	720528	Soil	2	FE450	ABJ21003463
K0466_11	244275	720453	Soil	3	FE450	ABJ21003463
K0466_12	244281	720371	Soil	75	FE450	ABJ21003463
K0466_13	244353	721250	Soil	2	FE450	ABJ21003463
K0466_14	244358	721168	Soil	2	FE450	ABJ21003463
K0466_15	244359	721091	Soil	2	FE450	ABJ21003463
K0466_16	244360	721009	Soil	2	FE450	ABJ21003463
K0466_17	244358	720930	Soil	2	FE450	ABJ21003463
K0466_18	244356	720850	Soil	4	FE450	ABJ21003463
K0466_19	244349	720771	Soil	2	FE450	ABJ21003463
K0466_20	244357	720690	Soil	2	FE450	ABJ21003463
K0466_21	244360	720607	Soil	2	FE450	ABJ21003463
K0466_22	244357	720527	Soil	4	FE450	ABJ21003463
K0466_23	244362	720451	Soil	4	FE450	ABJ21003463
K0466_24	244351	720368	Soil	18	FE450	ABJ21003463
K0466_25	244436	721247	Soil	2	FE450	ABJ21003463
K0466_26	244437	721170	Soil	2	FE450	ABJ21003463
K0466_27	244435	721091	Soil	2	FE450	ABJ21003463
K0466_28	244441	721009	Soil	7	FE450	ABJ21003463
K0466_29	244437	720931	Soil	2	FE450	ABJ21003463
K0466_30	244440	720848	Soil	2	FE450	ABJ21003463
K0466_31	244436	720769	Soil	2	FE450	ABJ21003463
K0466_32	244438	720690	Soil	2	FE450	ABJ21003463
K0466_33	244430	720611	Soil	2	FE450	ABJ21003463
K0466_34	244438	720529	Soil	2	FE450	ABJ21003463
K0466_35	244435	720451	Soil	18	FE450	ABJ21003463
K0466_36	244442	720373	Soil	2	FE450	ABJ21003463
K0466_37	244519	721251	Soil	2	FE450	ABJ21003463
K0466_38	244515	721173	Soil	2	FE450	ABJ21003463
K0466_39	244516	721090	Soil	2	FE450	ABJ21003463
K0466_40	244517	721008	Soil	2	FE450	ABJ21003463
K0466_41	244518	720931	Soil	2	FE450	ABJ21003463
K0466_42	244517	720852	Soil	2	FE450	ABJ21003463
K0466_43	244518	720773	Soil	2	FE450	ABJ21003463
K0466_44	244520	720688	Soil	2	FE450	ABJ21003463

K0466_45	244517	720611	Soil	9	FE450	ABJ21003463
K0466_46	244518	720527	Soil	2	FE450	ABJ21003463
K0466_47	244522	720442	Soil	3	FE450	ABJ21003463
K0466_48	244510	720365	Soil	11	FE450	ABJ21003463
K0466_49	244596	721252	Soil	2	FE450	ABJ21003463
K0466_50	244598	721169	Soil	2	FE450	ABJ21003463
K0466_51	244595	721190	Soil	2	FE450	ABJ21003463
K0466_52	244597	721012	Soil	2	FE450	ABJ21003463
K0466_53	244598	720932	Soil	2	FE450	ABJ21003463
K0466_54	244597	720850	Soil	2	FE450	ABJ21003463
K0466_55	244539	720771	Soil	2	FE450	ABJ21003463
K0466_56	244598	720688	Soil	2	FE450	ABJ21003463
K0466_57	244596	720609	Soil	2	FE450	ABJ21003463
K0466_58	244594	720532	Soil	2	FE450	ABJ21003463
K0466_59	244599	720443	Soil	7	FE450	ABJ21003463
K0466_60	244597	720364	Soil	2	FE450	ABJ21003463
K0466_61	244678	721252	Soil	4	FE450	ABJ21003463
K0466_62	244677	721170	Soil	2	FE450	ABJ21003463
K0466_63	244680	721088	Soil	2	FE450	ABJ21003463
K0466_64	244678	721010	Soil	6	FE450	ABJ21003463
K0466_65	244679	720931	Soil	2	FE450	ABJ21003463
K0466_66	244678	720852	Soil	2	FE450	ABJ21003463
K0466_67	244678	720772	Soil	2	FE450	ABJ21003463
K0466_68	244678	720692	Soil	2	FE450	ABJ21003463
K0466_69	244680	720670	Soil	2	FE450	ABJ21003463
K0466_70	244678	720529	Soil	2	FE450	ABJ21003463
K0466_71	244678	720452	Soil	6	FE450	ABJ21003463
K0466_72	244676	720370	Soil	2	FE450	ABJ21003463
K0466_73	244757	721251	Soil	2	FE450	ABJ21003463
K0466_74	244759	721171	Soil	4	FE450	ABJ21003463
K0466_75	244757	721091	Soil	2	FE450	ABJ21003463
K0466_76	244757	720011	Soil	2	FE450	ABJ21003463
K0466_77	244756	720929	Soil	2	FE450	ABJ21003463
K0466_78	244755	720851	Soil	2	FE450	ABJ21003463
K0466_79	244760	720772	Soil	2	FE450	ABJ21003463
K0466_80	244759	720690	Soil	2	FE450	ABJ21003463
K0466_81	244760	720605	Soil	3	FE450	ABJ21003463
K0466_82	244758	720528	Soil	2	FE450	ABJ21003463
K0466_83	244758	720453	Soil	11	FE450	ABJ21003463
K0466_84	244760	720370	Soil	2	FE450	ABJ21003463
 K0466_85	244833	721251	Soil	3	FE450	ABJ21003463
K0466_86	244839	721167	Soil	2	FE450	ABJ21003463
K0466_87	244838	721092	Soil	10	FE450	ABJ21003463
K0466_88	244836	721009	Soil	2	FE450	ABJ21003463

K0466_89	244841	720932	Soil	2	FE450		ABJ21003463	
K0466_90	244837	720851	Soil	2	FE450		ABJ21003463	
K0466_91	244837	720767	Soil	4	FE450		ABJ21003463	
K0466_92	244841	720691	Soil	2	FE450		ABJ21003463	
K0466_93	244839	720613	Soil	2	FE450		ABJ21003463	
K0466_94	244834	720530	Soil	2	FE450		ABJ21003463	
K0466_95	244837	720450	Soil	2	FE450		ABJ21003463	
K0466_96	244835	720370	Soil	2	FE450		ABJ21003463	
SV -01	245224	723369	Soil Pulp	93	FE450		ABJ23001575	
SV-02	245315	723328	Soil Pulp	82	FE450		ABJ23001575	
SV-03	245227	723329	Soil Pulp	230	FE450		ABJ23001575	
SV-04	245248	723518	Soil Pulp	114	FE450		ABJ23001575	
SV-05	245241	723615	Soil Pulp	234	FE450		ABJ23001575	
SV-06	245241	723615	DUP of SV-	-05		265	FE450	ABJ23001575
SV-07	245335	723624	Soil Pulp	184	FE450		ABJ23001575	
SV-08	245338	723730	Soil Pulp	190	FE450		ABJ23001575	
SV-09	245200	723084	Soil Pulp	41	FE450		ABJ23001575	
SV-10	245128	723098	Soil Pulp	1944	FE450		ABJ23001575	
SV-11	245047	723227	Soil Pulp	205	FE450		ABJ23001575	
SV-12	245094	723093	Soil Pulp	394	FE450		ABJ23001575	
SV-13	245012	723140	Soil Pulp	40	FE450		ABJ23001575	
SV-14	244950	723098	Soil Pulp	93	FE450		ABJ23001575	
			•					
SV-15	244903	723085	Soil Pulp	223	FE450		ABJ23001575	
SV-15 SV-15b	244903 244903	723085 723085	Soil Pulp DUP of SV-	223 -15	FE450	178	ABJ23001575 FE450	ABJ23001575
			DUP of SV-		FE450 FE450	178		ABJ23001575
SV-15b	244903	723085	-	-15 59		178	FE450	ABJ23001575
SV-15b SV-17	244903 244813	723085 723080 723172	DUP of SV Soil Pulp Soil Pulp	-15	FE450	178	FE450 ABJ23001575	ABJ23001575
SV-15b SV-17 SV-18	244903 244813 244835	723085 723080	DUP of SV Soil Pulp	-15 59 160	FE450 FE450	178	FE450 ABJ23001575 ABJ23001575	ABJ23001575
SV-15b SV-17 SV-18 SV-19	244903 244813 244835 245182	723085 723080 723172 723263	DUP of SV Soil Pulp Soil Pulp Soil Pulp Soil Pulp	-15 59 160 96 13	FE450 FE450 FE450	178	FE450 ABJ23001575 ABJ23001575 ABJ23001575	ABJ23001575
SV-15b SV-17 SV-18 SV-19 SV-20 SV-21	244903 244813 244835 245182 244904 244915	723085 723080 723172 723263 722938 723128	DUP of SV Soil Pulp Soil Pulp Soil Pulp Soil Pulp Soil Pulp	-15 59 160 96 13 46	FE450 FE450 FE450 FE450 FE450	178	FE450 ABJ23001575 ABJ23001575 ABJ23001575 ABJ23001575 ABJ23001575	ABJ23001575
SV-15b SV-17 SV-18 SV-19 SV-20	244903 244813 244835 245182 244904 244915	723085 723080 723172 723263 722938 723128 723317	DUP of SV Soil Pulp Soil Pulp Soil Pulp Soil Pulp Soil Pulp	-15 59 160 96 13 46 52	FE450 FE450 FE450 FE450 FE450 FE450	178	FE450 ABJ23001575 ABJ23001575 ABJ23001575 ABJ23001575	ABJ23001575
SV-15b SV-17 SV-18 SV-19 SV-20 SV-21 SV-22	244903 244813 244835 245182 244904 244915 245052	723085 723080 723172 723263 722938 723128	DUP of SV Soil Pulp Soil Pulp Soil Pulp Soil Pulp Soil Pulp Soil Pulp	-15 59 160 96 13 46 52 43	FE450 FE450 FE450 FE450 FE450	178	FE450 ABJ23001575 ABJ23001575 ABJ23001575 ABJ23001575 ABJ23001575	ABJ23001575
SV-15b SV-17 SV-18 SV-19 SV-20 SV-21 SV-22 SV-23	244903 244813 244835 245182 244904 244915 245052 244919	723085 723080 723172 723263 722938 723128 723317 723212	DUP of SV Soil Pulp Soil Pulp Soil Pulp Soil Pulp Soil Pulp Soil Pulp Soil Pulp	-15 59 160 96 13 46 52 43 33	FE450 FE450 FE450 FE450 FE450 FE450 FE450 FE450	178	FE450 ABJ23001575 ABJ23001575 ABJ23001575 ABJ23001575 ABJ23001575 ABJ23001575	ABJ23001575
SV-15b SV-17 SV-18 SV-19 SV-20 SV-21 SV-22 SV-23 SV-24	244903 244813 244835 245182 244904 244915 245052 244919 244835	723085 723080 723172 723263 722938 723128 723317 723212 723029	DUP of SV Soil Pulp Soil Pulp Soil Pulp Soil Pulp Soil Pulp Soil Pulp Soil Pulp Soil Pulp	-15 59 160 96 13 46 52 43 33 18	FE450 FE450 FE450 FE450 FE450 FE450 FE450	178	FE450 ABJ23001575 ABJ23001575 ABJ23001575 ABJ23001575 ABJ23001575 ABJ23001575 ABJ23001575	ABJ23001575
SV-15b SV-17 SV-18 SV-20 SV-20 SV-21 SV-22 SV-22 SV-23 SV-24 SV-25	244903 244813 244835 245182 244904 244915 245052 244919 244835 245117	723085 723080 723172 723263 722938 723128 723317 723212 723029 723015	DUP of SV Soil Pulp Soil Pulp Soil Pulp Soil Pulp Soil Pulp Soil Pulp Soil Pulp Soil Pulp	-15 59 160 96 13 46 52 43 33 18 21	FE450 FE450 FE450 FE450 FE450 FE450 FE450 FE450 FE450	178	FE450 ABJ23001575 ABJ23001575 ABJ23001575 ABJ23001575 ABJ23001575 ABJ23001575 ABJ23001575 ABJ23001575	ABJ23001575
SV-15b SV-17 SV-18 SV-20 SV-21 SV-22 SV-23 SV-23 SV-24 SV-25 SV-26 SV-27	244903 244813 244835 245182 244904 244915 245052 244919 244835 245117 245195 245206	723085 723080 723172 723263 722938 723128 723317 723212 723029 723015 723004	DUP of SV Soil Pulp Soil Pulp Soil Pulp Soil Pulp Soil Pulp Soil Pulp Soil Pulp Soil Pulp Soil Pulp Soil Pulp	-15 59 160 96 13 46 52 43 33 18 21 16	FE450 FE450 FE450 FE450 FE450 FE450 FE450 FE450 FE450 FE450	178	FE450 ABJ23001575 ABJ23001575 ABJ23001575 ABJ23001575 ABJ23001575 ABJ23001575 ABJ23001575 ABJ23001575 ABJ23001575	ABJ23001575
SV-15b SV-17 SV-18 SV-19 SV-20 SV-21 SV-22 SV-23 SV-23 SV-24 SV-25 SV-25 SV-25 SV-26 SV-27 SV-28	244903 244813 244835 245182 244904 244915 245052 244919 244835 245117 245195 245206 245078	723085 723080 723172 723263 722938 723128 723317 723212 723029 723015 723004 722968 723022	DUP of SV Soil Pulp Soil Pulp Soil Pulp Soil Pulp Soil Pulp Soil Pulp Soil Pulp Soil Pulp Soil Pulp Soil Pulp	-15 59 160 96 13 46 52 43 33 18 21 16 71	FE450 FE450 FE450 FE450 FE450 FE450 FE450 FE450 FE450 FE450 FE450	178	FE450 ABJ23001575 ABJ23001575 ABJ23001575 ABJ23001575 ABJ23001575 ABJ23001575 ABJ23001575 ABJ23001575 ABJ23001575 ABJ23001575	ABJ23001575
SV-15b SV-17 SV-18 SV-20 SV-21 SV-22 SV-23 SV-23 SV-24 SV-25 SV-25 SV-26 SV-27 SV-28 SV-28 SV-30	244903 244813 244835 245182 244904 244915 245052 244919 244835 245117 245195 245206 245078 244946	723085 723080 723172 723263 722938 723128 723317 723212 723029 723015 723004 722968 723022 722815	DUP of SV Soil Pulp Soil Pulp	-15 59 160 96 13 46 52 43 33 18 21 16 71 18	FE450 FE450 FE450 FE450 FE450 FE450 FE450 FE450 FE450 FE450 FE450 FE450	178	FE450 ABJ23001575 ABJ23001575 ABJ23001575 ABJ23001575 ABJ23001575 ABJ23001575 ABJ23001575 ABJ23001575 ABJ23001575 ABJ23001575 ABJ23001575	ABJ23001575
SV-15b SV-17 SV-18 SV-20 SV-21 SV-22 SV-23 SV-23 SV-24 SV-25 SV-25 SV-26 SV-26 SV-27 SV-28 SV-28 SV-30 SV-31	244903 244813 244835 245182 244904 244915 245052 244919 244835 245117 245195 245206 245078 244946 244951	723085 723080 723172 723263 722938 723128 723317 723212 723029 723015 723004 722968 723022 722815 72292	DUP of SV Soil Pulp Soil Pulp	-15 59 160 96 13 46 52 43 33 18 21 16 71 18 87	FE450 FE450 FE450 FE450 FE450 FE450 FE450 FE450 FE450 FE450 FE450 FE450 FE450	178	FE450 ABJ23001575 ABJ23001575 ABJ23001575 ABJ23001575 ABJ23001575 ABJ23001575 ABJ23001575 ABJ23001575 ABJ23001575 ABJ23001575 ABJ23001575 ABJ23001575	ABJ23001575
SV-15b SV-17 SV-18 SV-20 SV-21 SV-22 SV-23 SV-23 SV-24 SV-25 SV-25 SV-26 SV-27 SV-28 SV-28 SV-30 SV-31 SV-32	244903 244813 244835 245182 244904 244915 245052 244919 244835 245117 245195 245206 245078 244946 244951 244967	723085 723080 723172 723263 722938 723128 723317 723212 723029 723015 723004 722968 723022 722815 72292 722874	DUP of SV Soil Pulp Soil Pulp	-15 59 160 96 13 46 52 43 33 18 21 16 71 18 87 29	FE450 FE450 FE450 FE450 FE450 FE450 FE450 FE450 FE450 FE450 FE450 FE450 FE450 FE450	178	FE450 ABJ23001575 ABJ23001575 ABJ23001575 ABJ23001575 ABJ23001575 ABJ23001575 ABJ23001575 ABJ23001575 ABJ23001575 ABJ23001575 ABJ23001575 ABJ23001575 ABJ23001575	ABJ23001575
SV-15b SV-17 SV-18 SV-20 SV-21 SV-22 SV-23 SV-23 SV-24 SV-25 SV-26 SV-26 SV-27 SV-28 SV-28 SV-30 SV-31 SV-31 SV-32 SV-33	244903 244813 244835 245182 244904 244915 245052 244919 244835 245117 245206 245078 244946 244951 244967 245108	723085 723080 723172 723263 722938 723128 723317 723212 723029 723015 723004 722968 723022 722815 722992 722874 722780	DUP of SV Soil Pulp Soil Pulp	-15 59 160 96 13 46 52 43 33 18 21 16 71 18 87 29 124	FE450 FE450 FE450 FE450 FE450 FE450 FE450 FE450 FE450 FE450 FE450 FE450 FE450 FE450 FE450	178	FE450 ABJ23001575 ABJ23001575 ABJ23001575 ABJ23001575 ABJ23001575 ABJ23001575 ABJ23001575 ABJ23001575 ABJ23001575 ABJ23001575 ABJ23001575 ABJ23001575 ABJ23001575 ABJ23001575	ABJ23001575
SV-15b SV-17 SV-18 SV-20 SV-21 SV-22 SV-23 SV-24 SV-25 SV-26 SV-26 SV-27 SV-28 SV-28 SV-30 SV-31 SV-31 SV-32 SV-33 SV-34	244903 244813 244835 245182 244904 244915 245052 244919 244835 245117 245195 245206 245078 244946 244951 244967 245108 245046	723085 723080 723172 723263 722938 723128 723317 723212 723029 723015 723004 722968 722968 722968 722815 722992 722874 722780 722698	DUP of SV Soil Pulp Soil Pulp	-15 59 160 96 13 46 52 43 33 18 21 16 71 18 87 29 124 53	FE450 FE450 FE450 FE450 FE450 FE450 FE450 FE450 FE450 FE450 FE450 FE450 FE450 FE450 FE450 FE450	178	FE450ABJ23001575	ABJ23001575
SV-15b SV-17 SV-18 SV-20 SV-21 SV-22 SV-23 SV-23 SV-23 SV-24 SV-25 SV-26 SV-25 SV-26 SV-27 SV-28 SV-28 SV-30 SV-31 SV-31 SV-32 SV-33 SV-34 SV-35	244903 244813 244835 245182 244904 244915 245052 244919 244835 245117 245195 245206 245078 244946 244951 244967 245108 245046 245154	723085 723080 723172 723263 722938 723128 723128 723017 723015 723004 722968 723022 722815 722952 722874 722780 722698 722698	DUP of SV Soil Pulp Soil Pulp	-15 59 160 96 13 46 52 43 33 18 21 16 71 18 87 29 124 53 99	FE450 FE450 FE450 FE450 FE450 FE450 FE450 FE450 FE450 FE450 FE450 FE450 FE450 FE450 FE450 FE450 FE450	178	FE450ABJ23001575	ABJ23001575
SV-15b SV-17 SV-18 SV-20 SV-21 SV-22 SV-23 SV-24 SV-25 SV-26 SV-26 SV-27 SV-28 SV-28 SV-30 SV-31 SV-31 SV-32 SV-33 SV-34	244903 244813 244835 245182 244904 244915 245052 244919 244835 245117 245195 245206 245078 244946 244951 244967 245108 245046	723085 723080 723172 723263 722938 723128 723317 723212 723029 723015 723004 722968 722968 722968 722815 722992 722874 722780 722698	DUP of SV Soil Pulp Soil Pulp	-15 59 160 96 13 46 52 43 33 18 21 16 71 18 87 29 124 53	FE450 FE450 FE450 FE450 FE450 FE450 FE450 FE450 FE450 FE450 FE450 FE450 FE450 FE450 FE450 FE450	178	FE450ABJ23001575	ABJ23001575

SV-38	245164	722517	Soil Pulp	2	FE450	ABJ23001575
SV-39	245247	722387	Soil Pulp	58	FE450	ABJ23001575
SV-40	245198	723217	Soil Pulp	150	FE450	ABJ23001575
SV-42	245202	722853	Soil Pulp	77	FE450	ABJ23001575
SV-43	245211	722697	Soil Pulp	173	FE450	ABJ23001575
SV-44	245249	722865	Soil Pulp	25	FE450	ABJ23001575
SV-45	245015	723495	Soil Pulp	67	FE450	ABJ23001575
SV-46	245038	723413	Soil Pulp	270	FE450	ABJ23001575
SV-47	244987	723410	Soil Pulp	221	FE450	ABJ23001575
SV-48	245103	723377	Soil Pulp	61	FE450	ABJ23001575
SV-49	244933	722579	Soil Pulp	18	FE450	ABJ23001575
SV-50	245020	722550	Soil Pulp	13	FE450	ABJ23001575
SV-51	245073	722631	Soil Pulp	114	FE450	ABJ23001575
SV-52	245208	722616	Soil Pulp	28	FE450	ABJ23001575
SV-54	244932	723532	Soil Pulp	9	FE450	ABJ23001575
SV-55	244879	723497	Soil Pulp	171	FE450	ABJ23001575
SV-56	244853	723550	Soil Pulp	2	FE450	ABJ23001575
SV-57	244881	723393	Soil Pulp	2	FE450	ABJ23001575
SV-58	244849	723350	Soil Pulp	8	FE450	ABJ23001575
SV-59	244944	723315	Soil Pulp	50	FE450	ABJ23001575
SV-60	244853	723217	Soil Pulp	2	FE450	ABJ23001575
SV-61	244970	723269	Soil Pulp	45	FE450	ABJ23001575
SV-62	245325	723107	Soil Pulp	240	FE450	ABJ23001575
SV-63	245329	723018	Soil Pulp	22	FE450	ABJ23001575
SV-64	245329	722912	Soil Pulp	29	FE450	ABJ23001575
13HA001	244859	723493	Soil	249	FE450	ABJ21002146
13HA002	244860	723463	Soil	91	FE450	ABJ21002146
13HA003	244862	723435	Soil	29	FE450	ABJ21002146
13HA004	244860	723403	Soil	10	FE450	ABJ21002146
13HA005	244863	723374	Soil	6	FE450	ABJ21002146
13HA006	244861	723343	Soil	7	FE450	ABJ21002146
13HA007	244864	723315	Soil	10	FE450	ABJ21002146
13HA008	244862	723285	Soil	15	FE450	ABJ21002146
13HA009	244861	723252	Soil	13	FE450	ABJ21002146
13HA010	244859	723223	Soil	13	FE450	ABJ21002146
13HA011	244893	723493	Soil	61	FE450	ABJ21002146
13HA012	244891	723463	Soil	27	FE450	ABJ21002146
13HA013	244891	723433	Soil	10	FE450	ABJ21002146
13HA014	244892	723403	Soil	14	FE450	ABJ21002146
13HA015	244890	723375	Soil	7	FE450	ABJ21002146
13HA016	244892	723338	Soil	12	FE450	ABJ21002146
13HA017	244890	723312	Soil	113	FE450	ABJ21002146
13HA018	244890	723279	Soil	12	FE450	ABJ21002146
13HA019	244889	723252	Soil	17	FE450	ABJ21002146

13HA020	244891	723222	Soil	138	FE450	ABJ21002146
13HA021	244920	723492	Soil	9	FE450	ABJ21002146
13HA022	244921	723463	Soil	22	FE450	ABJ21002146
13HA023	244921	723432	Soil	12	FE450	ABJ21002146
13HA024	244920	723402	Soil	10	FE450	ABJ21002146
13HA025	244915	723375	Soil	367	FE450	ABJ21002146
13HA026	244920	723342	Soil	16	FE450	ABJ21002146
13HA027	244920	723313	Soil	19	FE450	ABJ21002146
13HA028	244921	723287	Soil	12	FE450	ABJ21002146
13HA029	244920	723252	Soil	40	FE450	ABJ21002146
13HA030	244923	723223	Soil	75	FE450	ABJ21002146
13HA031	244951	723491	Soil	6	FE450	ABJ21002146
13HA032	244950	723465	Soil	12	FE450	ABJ21002146
13HA033	244948	723431	Soil	140	FE450	ABJ21002146
13HA034	244948	723400	Soil	302	FE450	ABJ21002146
13HA035	244951	723370	Soil	186	FE450	ABJ21002146
13HA036	244952	723342	Soil	53	FE450	ABJ21002146
13HA037	244952	723314	Soil	45	FE450	ABJ21002146
13HA038	244950	723282	Soil	77	FE450	ABJ21002146
13HA039	244953	723251	Soil	23	FE450	ABJ21002146
13HA040	244949	723222	Soil	18	FE450	ABJ21002146
13HA041	244982	723496	Soil	25	FE450	ABJ21002146
13HA042	244981	723463	Soil	128	FE450	ABJ21002146
13HA043	244982	723434	Soil	945	FE450	ABJ21002146
13HA044	244985	723401	Soil	880	FE450	ABJ21002146
13HA045	244980	723375	Soil	34	FE450	ABJ21002146
13HA046	244979	723345	Soil	245	FE450	ABJ21002146
13HA047	244979	723315	Soil	84	FE450	ABJ21002146
13HA048	244980	723282	Soil	73	FE450	ABJ21002146
13HA049	244978	723252	Soil	42	FE450	ABJ21002146
13HA050	244981	723220	Soil	62	FE450	ABJ21002146
13HA051	245006	723493	Soil	86	FE450	ABJ21002146
13HA052	245012	723464	Soil	178	FE450	ABJ21002146
13HA053	245009	723435	Soil	465	FE450	ABJ21002146
13HA054	245010	723403	Soil	360	FE450	ABJ21002146
13HA055	245012	723376	Soil	1985	FE450	ABJ21002146
13HA056	245014	723344	Soil	86	FE450	ABJ21002146
13HA057	245010	723316	Soil	69	FE450	ABJ21002146
13HA058	245010	723283	Soil	63	FE450	ABJ21002146
13HA059	245015	723254	Soil	27	FE450	ABJ21002146
13HA060	245012	723224	Soil	20	FE450	ABJ21002146
13HA061	245041	723493	Soil	169	FE450	ABJ21002146
13HA062	245042	723461	Soil	152	FE450	ABJ21002146
13HA063	245044	723433	Soil	271	FE450	ABJ21002146

13HA064	245039	723403	Soil	56	FE450	ABJ21002146
13HA065	245040	723374	Soil	560	FE450	ABJ21002146
13HA066	245039	723344	Soil	47	FE450	ABJ21002146
13HA067	245039	723312	Soil	142	FE450	ABJ21002146
13HA068	245043	723283	Soil	42	FE450	ABJ21002146
13HA069	245038	723254	Soil	88	FE450	ABJ21002146
13HA070	245039	723222	Soil	37	FE450	ABJ21002146
13HA071	245068	723490	Soil	61	FE450	ABJ21002146
13HA072	245073	723490	Soil	1115	FE450	ABJ21002146
13HA073	245070	723430	Soil	207	FE450	ABJ21002146
13HA074	245073	723401	Soil	122	FE450	ABJ21002146
13HA075	245070	723372	Soil	1193	FE450	ABJ21002146
13HA076	245069	723338	Soil	71	FE450	ABJ21002146
13HA077	245073	723313	Soil	94	FE450	ABJ21002146
13HA078	245074	723285	Soil	296	FE450	ABJ21002146
13HA079	245071	723257	Soil	323	FE450	ABJ21002146
13HA080	245069	723216	Soil	307	FE450	ABJ21002146
13HA081	245101	723494	Soil	15	FE450	ABJ21002146
13HA082	245105	723465	Soil	37	FE450	ABJ21002146
13HA083	245102	723431	Soil	430	FE450	ABJ21002146
13HA084	245104	723407	Soil	107	FE450	ABJ21002146
13HA085	245103	723373	Soil	65	FE450	ABJ21002146
13HA086	245104	723342	Soil	160	FE450	ABJ21002146
13HA087	245101	723316	Soil	218	FE450	ABJ21002146
13HA088	245092	723283	Soil	60	FE450	ABJ21002146
13HA089	245102	723248	Soil	129	FE450	ABJ21002146
13HA090	245100	723225	Soil	154	FE450	ABJ21002146
13HA091	245130	723486	Soil	619	FE450	ABJ21002146
13HA092	245133	723460	Soil	35	FE450	ABJ21002146
13HA093	245131	723433	Soil	41	FE450	ABJ21002146
13HA094	245131	723403	Soil	50	FE450	ABJ21002146
13HA095	245130	723369	Soil	62	FE450	ABJ21002146
13HA096	245130	723341	Soil	75	FE450	ABJ21002146
13HA097	245130	723310	Soil	114	FE450	ABJ21002146
13HA098	245132	723280	Soil	241	FE450	ABJ21002146
13HA099	245126	723254	Soil	911	FE450	ABJ21002146
13HA100	245127	723223	Soil	73	FE450	ABJ21002146
13HA101	245162	723488	Soil	45	FE450	ABJ21002146
13HA102	245163	723464	Soil	95	FE450	ABJ21002146
13HA103	245159	723431	Soil	490	FE450	ABJ21002146
13HA104	245163	723404	Soil	180	FE450	ABJ21002146
13HA105	245159	723373	Soil	72	FE450	ABJ21002146
13HA106	245163	723341	Soil	169	FE450	ABJ21002146
13HA107	245163	723314	Soil	226	FE450	ABJ21002146

13HA108	245162	723284	Soil	56	FE450	ABJ21002146
13HA109	245161	723256	Soil	165	FE450	ABJ21002146
13HA110	245162	723228	Soil	91	FE450	ABJ21002146
13HA111	245189	723495	Soil	44	FE450	ABJ21002146
13HA112	245192	723463	Soil	42	FE450	ABJ21002146
13HA113	245191	723436	Soil	76	FE450	ABJ21002146
13HA114	245188	723407	Soil	219	FE450	ABJ21002146
13HA115	245192	723374	Soil	186	FE450	ABJ21002146
13HA116	245194	723342	Soil	182	FE450	ABJ21002146
13HA117	245189	723312	Soil	98	FE450	ABJ21002146
13HA118	245192	723285	Soil	96	FE450	ABJ21002146
13HA120	245190	723219	Soil	215	FE450	ABJ21002146
13HA121	245221	723493	Soil	43	FE450	ABJ21002146
13HA122	245222	723466	Soil	39	FE450	ABJ21002146
13HA123	245221	723436	Soil	114	FE450	ABJ21002146
13HA124	245226	723401	Soil	64	FE450	ABJ21002146
13HA125	245219	723376	Soil	422	FE450	ABJ21002146
13HA126	245218	723342	Soil	236	FE450	ABJ21002146
13HA127	245225	723314	Soil	101	FE450	ABJ21002146
13HA128	245225	723286	Soil	290	FE450	ABJ21002146
13HA130	245220	723224	Soil	1242	FE450	ABJ21002146
13HA131	245252	723496	Soil	400	FE450	ABJ21002146
13HA132	245246	723463	Soil	137	FE450	ABJ21002146
13HA133	245250	723430	Soil	71	FE450	ABJ21002146
13HA134	245249	723404	Soil	60	FE450	ABJ21002146
13HA135	245250	723375	Soil	218	FE450	ABJ21002146
13HA136	245254	723340	Soil	128	FE450	ABJ21002146
13HA137	245252	723311	Soil	97	FE450	ABJ21002146
13HA138	245249	723277	Soil	486	FE450	ABJ21002146
13HA139	245251	723251	Soil	1211	FE450	ABJ21002146
13HA140	245252	723222	Soil	427	FE450	ABJ21002146
13HA141	245281	723493	Soil	185	FE450	ABJ21002146
13HA142	245280	723464	Soil	49	FE450	ABJ21002146
13HA143	245279	723437	Soil	65	FE450	ABJ21002146
13HA144	245279	723395	Soil	642	FE450	ABJ21002146
13HA145	245277	723373	Soil	471	FE450	ABJ21002146
13HA146	245282	723344	Soil	139	FE450	ABJ21002146
13HA147	245286	723316	Soil	495	FE450	ABJ21002146
13HA148	245280	723284	Soil	129	FE450	ABJ21002146
13HA149	245279	723257	Soil	181	FE450	ABJ21002146
13HA151	245310	723487	Soil	32	FE450	ABJ21002146
13HA152	245314	723462	Soil	46	FE450	ABJ21002146
13HA153	245311	723428	Soil	848	FE450	ABJ21002146
13HA154	245311	723402	Soil	80	FE450	ABJ21002146

•

13HA155	245313	723373	Soil	63	FE450	ABJ21002146
13HA156	245315	723341	Soil	290	FE450	ABJ21002146
13HA157	245311	723316	Soil	70	FE450	ABJ21002146
13HA158	245310	723282	Soil	125	FE450	ABJ21002146
13HA159	245310	723252	Soil	48	FE450	ABJ21002146
13HA160	245312	723224	Soil	183	FE450	ABJ21002146